



# Live life connected at Lyra

Welcome to Lyra, Stockland's newest community located in the established suburb of Beveridge, 46.7km north of Melbourne's CBD. Perfectly positioned within Melbourne's northern growth corridor, you and your family can enjoy great access to an extensive range of amenity from the day you move in.

With 70 years' experience developing communities across Australia, Stockland understands what it takes to create a thriving community. Lyra has been carefully designed to ensure that you're never more than a short walk from the things that matter most, from schools to shops, parks and transport links.

Stockland Lyra is your opportunity to create the life you want, with friends and family around.



All future infrastructure and amenities proposed for Stockland Lyra as at March 2022. The delivery and location of proposed infrastructure, facilities, amenities, services and destinations is indicative only and may change due to future circumstances. All distance references are estimates only, refer to distance by car (unless specified otherwise), and are based on information obtained from Google Maps at the time of publication (March 2022).





## Connected to what matters most

Stockland Lyra has been thoughtfully designed to ensure that you are never more than a short walk from the things that matter most; shops, schools or transport links.

Featuring over 23 hectares of open space, a proposed local town centre, proposed Beveridge Train Station and both a primary and secondary government school, Stockland Lyra is the perfect place to build your dream home.



### Shopping and Amenities

Proposed Local Town Centre Proposed Community Facility Beveridge Post Office - 1.2km Aldi Wallan - 7.5km Woolworths Wallan – 8.4km Coles Merrifield City – 12.2km Craigieburn Central Shopping Centre - 17.7km

### Public Transport and Access

Proposed Beveridge Train Station Hume Freeway – 1.1km Wallan Train Station - 10.2km Donnybrook Train Station - 11.1km Melbourne CBD - 46.1km

#### D Leisure Centres

Mandalay Golf Course - 2.9km Wallan Football Club - 7.3km Wallan Bowling Club - 7.6km Hume Community Centre - 11.7km Future Kalkallo Sports Reserve – 11.7km Hidden Valley Golf and Country Club – 12.4km

#### **(iii)** Education and Childcare Centres

Proposed Government Primary School Proposed Government Secondary School Beveridge Primary School - 950m Mandalay Early Learning Centre - 2.7km Creative Garden Early Learning Wallan – 7km Wallan Secondary College – 7.5km Green Leaves Early Learning Cloverton

Our Lady of the Way Catholic Primary School - 10.5km

Future Gilgai Plains Primary School – 10.9km Future Hume Anglican Grammar Kalkallo Campus - 11.7km Hume Anglican Grammar Donnybrook

Campus – 14km

Gaayip-Yagila Primary School – 14.1km Whittlesea Secondary College - 16.1km

#### Parks & Outdoor Space

Proposed Sports Reserve Proposed Local Park & Playground Proposed Wetland Proposed Drainage Reserve

#### Medical Centres

Wallan Medical & Specialist Centre - 8km Northern Hospital Epping - 24.8km

#### Proposed Sales & Information Centre

#### Legend

Residential

Future Residential

Proposed Superlot

Future Heritage Sites


Masterplan supplied for the purpose of providing an impression of Stockland's Lyra Community and the approximate location of existing and proposed third party infrastructure, facilities, amenities, services and destinations, and is not intended to be used for any other purpose. Indications of location, distance or size are approximate and for indicative purposes only. Subject to change. Not to scale. Stockland does not make any representation or give any warranty in relation to the future development of the site, or the current or future amenity, location or existence of any facilities, services or destinations. All distance and travel timeframe references are estimates only, refer to distance by car or driving time (unless specified otherwise), and are based on information obtained from Google Maps at the time of publication (March 2022). For more information regarding the proposed Beveridge Train Station, please refer to the Lockerbie North Precinct Structure plan: https://www.planning.vic.gov.au/resource-library/incorporated-documents/ mitchell/C081-Lockerbie-North-Precinct-Structure-Plan,-Part-1.pdf





## Your place to connect with neighbours

Stockland Lyra will become home to approximately 1400 families. The beauty of living in a tight-knit community means that your neighbours become lifelong friends. Stockland's Community Development program plans to host events for adults and children to encourage residents to explore their surroundings and form meaningful connections with like-minded people, right in the heart of the Beveridge community.







.....

#### A place with great access

Commute to Melbourne's CBD with ease, Lyra is conveniently located 1.1km from the Hume Freeway, and only 11.1km from Donnybrook Train Station.

.....

#### A place to grow

Quality education is on your doorstep at Stockland Lyra with a great range of private and government-run childcare and schools in the area, including three early learning centres, four primary schools and two secondary schools. Plus, there are proposed government primary and secondary schools planned for Stockland Lyra.

#### A place to explore


With a tranquil waterway running through the centre of the community and lush parkland and bush walks close by, there are so many reasons to stay active and enjoy the great outdoors at Stockland Lyra. Lead a leisurely, friendly lifestyle where you can exercise at the local sports or golf clubs, play, walk the dog and catch up with friends and family.

......

All future infrastructure and amenities proposed for Stockland Lyra as at March 2022. The delivery and location of existing and proposed infrastructure, facilities, amenities, services and destinations is indicative only and may change due to future circumstances. All distance and travel timeframe references are estimates only, refer to distance by car or driving time (unless specified otherwise), and are based on information obtained from Google Maps at the time of publication (March 2022).

10 1





## The Stockland Story

For 70 years we've been creating places that meet the needs of our customers and communities.

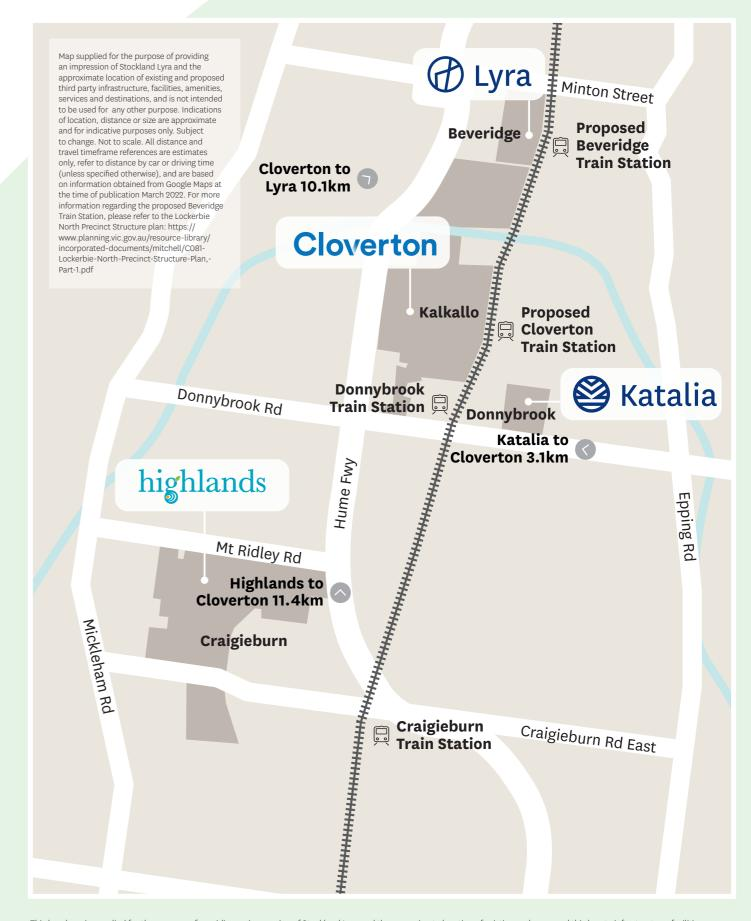
And for 70 years those customers and communities have been growing, adapting, sharing and changing our places into their places.

At Stockland we believe in environmental sustainability, but just as importantly, we believe in social sustainability: we create places where communities thrive.

We make the place. You make them your own.



### Stockland communities in Melbourne's north



This brochure is supplied for the purpose of providing an impression of Stockland Lyra and the approximate location of existing and proposed third party infrastructure, facilities, amenities, services and destinations, and is not intended to be used for any other purpose. All details, images and statements are based on the intention of, and information available to, Stockland as at the time of publication (March 2022) and may change due to future circumstances. This document is not legally binding on Stockland. Stockland does not give any warranty in relation to any information contained in this document. Stockland does not accept any liability for loss or damage arising as a result of any reliance on this document or its contents.

