



INTERNAL REF. 300315

2021/2022 Annual Compliance Report - EPBC 2011/5987

Caloundra South

Prepared for Stockland Development Pty Ltd 5 April 2002

Document Control

Document	2021/2022 Annual Compliance Report – EPBC 2011/5987
File Location	\\filer.nasuni.local\SMECANZ\Projects\300315\30031518\006_Rptg\Draft\2.2d
Project Name	Caloundra South
Project Number	30031518
Revision Number	01

Revision History

Revision No.	Date	Prepared By	Reviewed By	Approved for Issue By
01	15/03/2022	Jordan Diflo	Mellissa Zulpo	Mellissa Zulpo
		Elise Elliott		

Issue Register

Distribution List	Date Issued	Number of Copies
Stockland Development Pty Ltd	5 April 2002	1

SMEC Company Details

Approved by	Mellissa Zulpo		
Address	6 Innovation Parkway, Birtinya QLD		
Telephone	0438 192 321	Facsimile	
Email	Mellissa.zulpo@smec.com	Website	www.smec.com
Signature			

The information within this document is and shall remain the property of:

SMEC and Stockland Pty Ltd

Important Notice

This report is confidential and is provided solely for the purposes of Annual Compliance Reporting to the Department of Agriculture, Water and the Environment under Condition 14 of EPBC Act approval 2011/5987. This report is provided pursuant to a Consultancy Agreement between SMEC Australia Pty Limited ("SMEC") and Stockland Development Pty Ltd, under which SMEC undertook to perform a specific and limited task for Stockland. This report is strictly limited to the matters stated in it and subject to the various assumptions, qualifications and limitations in it and does not apply by implication to other matters. SMEC makes no representation that the scope, assumptions, qualifications and exclusions set out in this report will be suitable or sufficient for other purposes nor that the content of the report covers all matters which you may regard as material for your purposes.

This report must be read as a whole. The executive summary is not a substitute for this. Any subsequent report must be read in conjunction with this report.

The report supersedes all previous draft or interim reports, whether written or presented orally, before the date of this report. This report has not and will not be updated for events or transactions occurring after the date of the report or any other matters which might have a material effect on its contents, or which come to light after the date of the report. SMEC is not obliged to inform you of any such event, transaction or matter nor to update the report for anything that occurs, or of which SMEC becomes aware, after the date of this report.

Unless expressly agreed otherwise in writing, SMEC does not accept a duty of care or any other legal responsibility whatsoever in relation to this report, or any related enquiries, advice or other work, nor does SMEC make any representation in connection with this report, to any person other than Stockland Development Pty Ltd. Any other person who receives a draft or a copy of this report (or any part of it) or discusses it (or any part of it) or any related matter with SMEC, does so on the basis that he or she acknowledges and accepts that he or she may not rely on this report nor on any related information or advice given by SMEC for any purpose whatsoever.

Table of Contents

1	introduc	tion	6
1.1	Reportin	g Period	6
1.2	EPBC Ap	proval	6
1.3	Location	of the Project	6
1.4	Overviev	v of Key Activities and Achievements	6
1.5	Summar	y of Compliance	7
2	Status o	f the Project	10
2.1	State Ap	provals	10
2.2	Bulk Eart	hworks and Civil Construction	12
2.3	Green St	ar Communities	12
2.4	Frog Por	nd Creation	12
2.5	Wallum S	Sedge Frog Research	14
2.6	Commun	nity Stewardship Program	15
2.7	Sedimen	t Basins and Construction Management	17
3	Approve	d Documents	18
4	EPBC Ap	oproval Conditions and Compliance	21
А р	pend	lices	
Appe	ndix A	Requirements of Approved Plans	33
Appe	ndix B	Map 2.2D	85
Anne	ndiv C	Ledger of Wallum Sedge Frog Habitat Created, Retained and Removed	26

List of Tables

Table 1: Approved documents in effect during the reporting period					
Table 2: EPBC Approval Conditions Compliance	22				
Table A 1: Approved documents in effect during the reporting period (Revision 8, September 2020)	33				
Table A 2: Compliance Assessment of the Vegetation Management and Rehabilitation Plan (Revision 8, Septe 2020)					
Table A 3: Compliance assessment of the PCEMP (Revision B, May 2020)	39				
Table A 4: Compliance Assessment of the Water Quality Management Plan (Revision 5, September 2020)	62				
Table A 5: Compliance Assessment of the Wallum Sedge Frog Management Plan (Revision G, May 2020)	69				
Table A 6: Compliance Assessment of the Wallum Sedge Frog Offset and Contingency Strategy (Revision 5, N					
List of Figures					
Figure 1-1: Regional context of Caloundra South (EPBC Act referral area)	8				
Figure 1-2: Illustrated Master Plan	9				
Figure 2-1: Current Precincts with Development Approval	11				
Figure 2-2: Completed Wallum Sedge Frog Habitat Ponds with in situ monitors	14				
Figure 2-3 and Figure 2-4 ACAG undertaking an EPZ trail walk to develop signage content	16				
Figure 2-5: Hybrid Sediment Basins in Operation	17				

Introduction 1

This Annual Compliance Report (ACR) has been prepared in accordance with the requirements of the Caloundra South Master Planned Community EPBC Act approval 2011/5987. Condition 14 requires Stockland to prepare and publish an ACR:

Within three (3) months of every twelve (12) month anniversary of commencement of the action (and until 12 months after the cessation of the action), the person undertaking the action must make public a report on their website, for the duration of the project, addressing compliance with the conditions of this approval over the previous twelve (12) months, including implementation of any management plans, reports, strategies and methods as specified in the conditions.'

The Caloundra South Master Planned Community was re-branded as "Aura - City of Colour" (Aura) for marketing purposes in October 2015. Reference is made throughout this ACR to Aura, being the Caloundra South project.

1.1 **Reporting Period**

This ACR addresses the status and compliance of the project against the conditions referred to in EPBC 2011/5987 for works carried out during the reporting period from 15 January 2021 to 14 January 2022.

1.2 **EPBC Approval**

Stockland Development Pty Ltd (ACN 000 064 835) (Stockland), as the Proponent for the Caloundra South Master Planned Community, was issued with an approval under the EPBC Act (EPBC 2011/5987) on 6 June 2013. EPBC 2011/5987 was subsequently amended by variations to Conditions 3, 8, 10 and 12 made pursuant to section 143 of the EPBC Act and will be referred to collectively as EPBC 2011/5987.

1.3 **Location of the Project**

Aura is an approved master planned community on Queensland's Sunshine Coast. The approximately 2,400 ha site is located 3 km from the Caloundra Major Activity Centre, 16 km south of Maroochydore, the Sunshine Coast's Principal Activity Centre, and approximately 100km north of Brisbane. Most of the site sits between Pelican Waters and the Bruce Highway, with a small portion of the site lying to the west of the highway.

The site and its regional context are shown in Figure 1-1, and the illustrated Master Plan is included as Figure 1-2.

1.4 **Overview of Key Activities and Achievements**

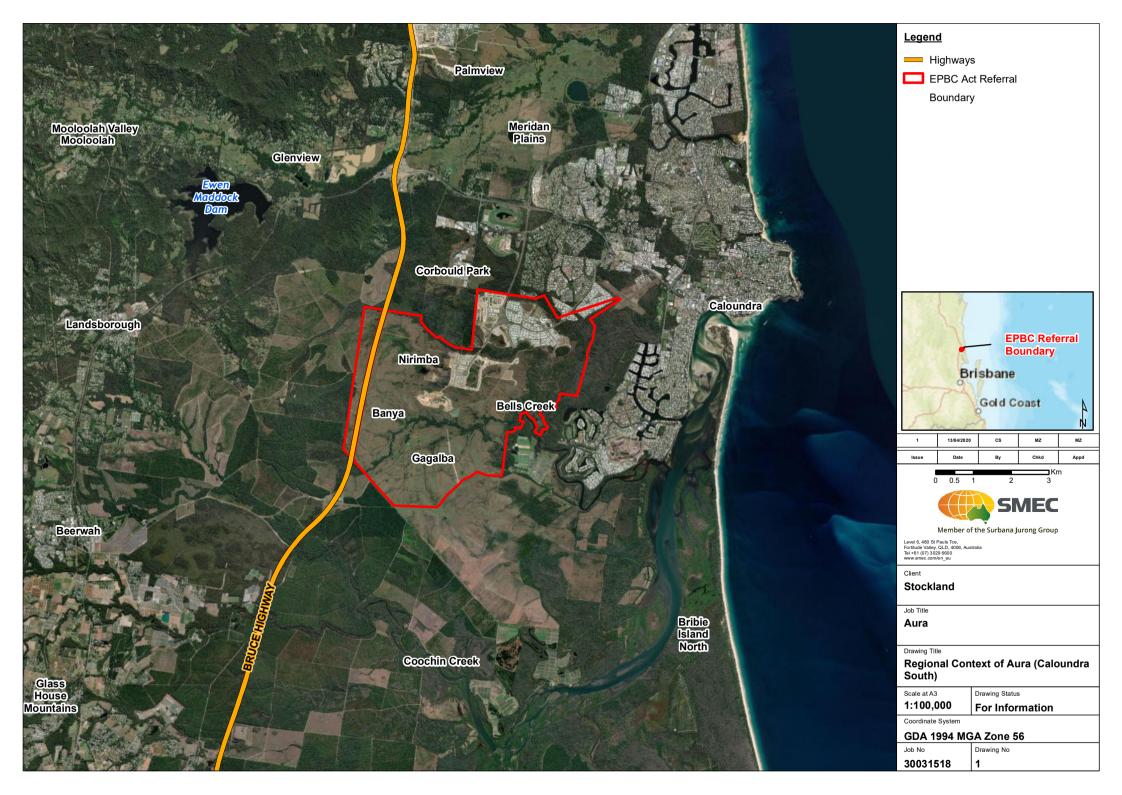
Numerous development and environmental management activities have been achieved on the project to date, including:

- Completion of construction of Wallum Sedge Frog ponds along the northern, central and southern movement corridors
- Monitoring of Wallum sedge frog populations on and off the site
- Ongoing water quality monitoring on and off the site
- Rehabilitation works across conservations areas associated with Precincts 2, 3-5 and 10 and 11
- Completion of Precincts 1, 2, 3-5 Stage 3B and 4 Stage Works
- Commencement of Precinct 3-5 Stage 7 and 9C Stage Works
- Implementation of the approved Precinct Construction Environmental Management Plan (PCEMP)
- Progression of bulk earthworks and civil construction in Precinct 3-6, 7-10 and 11-14
- Continuation of the final stages of Bells Creek Arterial (Stages 3 and 4), which will provide convenient access to and from the Bruce Highway.

Stockland, its contractors and consultants have worked with the commonwealth, state and local governments to implement procedures to take this project forward over the longer term. With a development timeline of up to 30 years, Stockland is committed to maintaining the project's excellent environmental record for the duration of the development process, whilst actively encouraging a sense of environmental stewardship and pride within the emerging community.

1.5 Summary of Compliance

During the reporting period, compliance has been achieved with all conditions of approval and requirements of approved plans. Evidence of compliance with the conditions of EPBC 2011/5987 for the reporting period from 15 January 2021 to 14 January 2022 is provided in Section 4, Table 2. Evidence of compliance with the requirements of Approved Plans prepared under the EPBC conditions of approval is provided in Appendix A.







DISPLAY VILLAGE

Aura Sales & Vision Centre Aura Display Village

® SHOPPING & SERVICES

Future Stockland Baringa with supermarket, tavern, medical and specialty shops

Future City Centre with future cinemas, retail, dining and entertainment centres

Future district and neighbourhood centres with cafes and specialty shops

Bellvista Marketplace - 2km Stockland Caloundra Shopping Centre - 7km Caloundra CBD - 8km

@ EDUCATION

20 proposed learning centres including:

5 public primary schools, including a state primary school in Baringa

public high schools, including a state high school in Baringa
 4 early learning centres, including a childcare centre in Baringa
 Up to 8 private schools

Urban university

⚠ COMMUNITY CENTRES

Civic plaza in Baringa and future civic plaza in the City Centre Future community centres located throughout the city Future sporting clubhouses at regional and neighbourhood sports fields

○ ENTERTAINMENT

Future 90 hectare City Centre with cinemas, retail, dining and entertainment centres

3 planned district retail centres with cafes and specialty shops 6 planned neighbourhood retail centres with cafes and convenience shops

2 future cultural precincts with performing arts facilities Future People's Place – an 11 hectare Southbank-style parkland

Future Central Park – sports stadium and recreation areas Café at the Aura Sales & Vision Centre

Bellvista Tavern – 2km

Caloundra CBD - 8km

PARKS AND OPEN SPACES

5 local parks within Baringa and many more located throughout the city

4 hectare neighbourhood sports park within Baringa and a number of village and district sports parks located throughout the city

Future 10 hectare regional recreation park within Baringa Future Central Park – park, playground and recreation areas

Proposed Lakes District recreation areas Proposed golf course

Adventure Playground at the Aura Sales & Vision Centre Kings Beach and Golden Beach – 9km

@ ENVIRONMENTAL

700 hectare Conservation Zone Future Environmental Education Centre Lamerough Creek Reserve

Blackbutt Forest

Bells Creek North and South Pumicestone Passage – 7km

⊕ BUSINESS

Business & Enterprise Park North Future Business & Enterprise Park West

Future City Centre with commercial and business centres Caloundra CBD – 8km

SOLUTION WALKING PATHS

200km of future dedicated bike roadways, bike paths and pedestrian pathways

PUBLIC TRANSPORT & ACCESS

Bells Creek Arterial from Caloundra Road to Baringa Future Bells Creek Arterial from Baringa to Bruce Highway Future Transit Centre in the City Centre

Future bus services to Aura and surrounding

regional areas Future CAMCOS rail line

uture CAMCOS rail line

Sunshine Coast Airport – 38km Brisbane CBD – 90km Brisbane Airport – 90km

MEDICAL

Future medical centre at Stockland Baringa Shopping Centre Bellvista Family Medical Practice – 2km Caloundra Hospital – 6km

Sunshine Coast University Hospital – 12km Sunshine Coast University Private Hospital – 12km

2 Status of the Project

2.1 State Approvals

A site-wide Master Plan was approved by the then Urban Land Development Authority (now Economic Development Queensland) in June 2012. Given the size and duration of the project, the project was divided into 19 Precincts.

Precinct 1 was granted approval for a Reconfiguration of a Lot from 1 into 344 Residential Lots, park, roads and drainage in July 2014.

Precinct 2 was granted approval for a Reconfiguration of a Lot from 2 Lots into 1652 Lots, 1 Mixed Use Lot, 2 District Centre Lots, Educational Establishment Lots, Community Centre Lots, Tourist Attraction, Parks and new roads in February 2015. This approval has been the subject of a number of minor change applications, the most recent of which was approved on 25 February 2021.

Precincts 3-5 were granted approval for a Reconfiguration of a Lot from 1 Lot into 184 Business and Industry Lots, 3 Showroom Lots, Open Space, Roads and Drainage in May 2015. This approval has been the subject of a number of minor change applications, the most recent of which was approved on 6 December 2021.

Town Centre (Precincts 7-10) was granted approval for a Reconfiguration of a Lot with a Plan of Development in November 2016. The Plan of Development permits 5000 dwellings provided through a combination of standard and multiple residential lots, retail, commercial, community, education, parks and drainage. This approval has been the subject of a number of minor change applications, the most recent of which was approved on 1 November 2021.

Aura Central (Precincts 11 and 12 (part)) was approved on 11 November 2019 for a Reconfiguration of Lot from 2 lots into 1,152 dwellings, a private school, neighbourhood retail centre, and community centre lots. This approval has been the subject of a number of minor change applications, the most recent of which was approved on 11 November 2021.

Aura Central (Precinct 11) The Precinct 11 P-6 State Primary School was approved on 20th August 2020 as a Reconfiguration of a lot to create a P-6 State Primary School lot in Precinct 11.

Aura Central (Precincts 11 - 14 (part)) was approved on 27 January 2022 for a Reconfiguring of a Lot in accordance with a Plan of Development to create 3,000 dwellings, commercial and retail uses, a Prep-6 State School, community, sport and recreation uses.

The locations of Precincts are illustrated in Figure 2-1.



Bulk Earthworks and Civil Construction 2.2

During the reporting period (15 January 2021 – 14 January 2022), the following construction activities were undertaken:

Precinct 2: Civil works and rehabilitation works completed in November 2021.

Precinct 3-6: Civil works, including rehabilitation and bioretention wetlands, are ongoing.

Town Centre: Bulk earthworks and civil construction continued within Precincts 7-9.

Aura Central: Bulk earthworks and civil construction continued within Precincts 10-14. Rehabilitation works continued in Precincts 10 and 11.

Bells Creek Arterial: Continuation of the final stages of Bells Creek Arterial (Stages 3 and 4), which will provide convenient access to and from the Bruce Highway.

Construction Contractors have prepared a CEMP for each work package. CEMPs include the relevant requirements of the EPBC conditions of approval and approved plans, as well the Construction Contractor's proposed approach to manage other environmental aspects on site during construction.

The Construction Contractor completes daily and weekly environmental checklists to assist in implementation of the PCEMP and the results are reported in the Monthly Environment Report.

2.3 **Green Star Communities**

The Caloundra South project was awarded a 6 Star Green Star Communities Rating from the Green Building Council of Australia in March 2015 and was re-certified in June 2020, maintaining its 6 Star rating. The highly coveted 6 Star Green Star - Communities rating signifies world leadership in the design of the masterplan, which sets the highest possible sustainability standards for the community both during construction and after it is completed. Aura was recognised for its:

- Heat island effect reduction through provision of open space and cool roofs, both of which reduce heat stress and contribute to energy savings in cooling homes.
- Veloways that provide leading cycling infrastructure, separating cyclists from motorists and improving cycling connections.
- Dark Sky Alliance-compliant LED street lights, which improve night sky amenity and reduce impact on nocturnal fauna.
- Aura's community stewardship program, which empowers the community to engage and contribute to the successful operation and longevity of the environment and society.

2.4 **Frog Pond Creation**

Frog ponds have been progressively constructed commensurate with adjacent development. In 2021, frog pond construction was fully completed across the Aura site, resulting in the realignment of the Wallum Sedge Frog northern, central and southern movement corridors. Frog ponds were constructed in accordance with the Wallum Sedge Frog Management Plan, with continual improvements made to the design based on monitoring data collected.

Frog ponds within the northern movement corridor (Precinct 2, Lamerough Creek) were created during the 2015/2016 reporting period. Compensatory habitat in the northern movement corridor achieved the success criteria outlined in the Wallum Sedge Frog Management Plan (WSFMP) and Precinct 2 Environmental Rehabilitation Plan in May 2021 and is now Off Maintenance. Monitoring has shown that this habitat supports the presence of all three Acid Frogs (Litoria olongburensis, Litoria freycineti, and Crinia tinnula) (Figure 2-2). Frog ponds along the northern bank of Bells Creek North (Precinct 2-5) were created during the 2016/17 reporting period and continue to be subject to biannual monitoring.

The majority of the ponds constructed across the southern bank of Bells Creek North comply with the percentage cover of native reeds/rushes and exotic grasses as per the WSFMP. Bells Creek North southern bank constructed ponds showed relatively low pH values for newly constructed ponds. Bells Creek North northern bank constructed ponds show low pH values. Retained habitat in Precinct 4/5 show water quality with a low pH and conductivity values, complaint with Key Performance Indicators (KPIs).

The majority of ponds along the northern and southern bank of Bells Creek South do not currently comply with the percentage cover of native reeds/rushes. However, cattle fencing completed in mid-2021 and further plant recruitment and growth will result in a greater vegetation percentage cover in the coming years. Bells Creek South northern and southern bank ponds show low pH values, which strongly indicates desirable water quality levels in most ponds.

Several Precinct 2 ponds required corrective actions in 2016, in response to high pH and low tannin staining water quality results. Results from the pH testing of these ponds show pH levels are continuing to improve and becoming increasingly compliant with KPIs.

Retained habitat areas associated with Precinct 2 shows a low pH and tannin stained waters, similar to that reported within control sites. Precinct 1 retained habitat shows elevated pH and low tannin staining. Continued monitoring is required to govern the temporal behaviour of water quality within the retained habitat of Precinct 1 and the effectiveness of the corrective actions implemented in January 2017.

Further information about the implementation of the Wallum Sedge Frog Management Plan is provided in Section 3 and Appendix A.










Figure 2-2: Completed Wallum Sedge Frog Habitat Ponds with in situ monitors

Wallum Sedge Frog Research 2.5

During the reporting period, ongoing research was funded via remaining funds provided by Stockland in 2019 (\$83,000 was provided) to the University of Queensland (UQ). Research was designed in support of actions identified in the 'National Recovery Plan for the Wallum Sedge Frog and other wallum-dependent frog species', including:

Action 3: Acquire information on threats relevant to wallum frogs to inform management (including competition from invading species).

Action 4: Engage stakeholders and the broader community in recovery of wallum frog species.

Action 6: Monitor wallum frog numbers and distribution (including multi-species population processes such as species co-occurrence and how these processes drive patterns in species composition and population sizes).

Key research tasks completed during the reporting period include the following:

- Acoustic monitoring protocols: An Acoustic Spatial Capture-Recapture (ASCR) training workshop was presented to researchers at UQ. This acoustic technique allows researchers to determine the population size of, and fine-scale habitat use by target frog species in wetlands where conventional methods are too intrusive and/or unlikely to yield accurate data (Action 6).
- Assessing the impact of interspecies competition on Wallum Sedge Frog populations: Research on the distribution of Wallum Sedge Frog and competitor species Eastern Sedge Frog with a specific focus on assessing acoustic competition using rhythm analysis (Actions 3 & 6).
- Ongoing: Frog acoustic data from 28 ponds across Aura (retained and created) are currently being collected for further analysis during 2022/23 in support of recovery actions 1 (Identify and assess essential habitat), 2 (Protect wallum frog populations and manage habitat) and 5 (Rehabilitate degraded wallum frog habitat).

2.6 **Community Stewardship Program**

The Aura Community Stewardship Program, guided by the Aura Community Advisory Group (ACAG), is now in its eighth year of implementation. The group continues to meet formally at a minimum of two occasions per year to discuss the project and opportunities, results from monitoring programs, and plan and review restoration management. The membership representation has remained reasonably constant at 15 groups, with minor changes to representation occurring over the 8 years. Currently the following are represented with 80% attendance at all meetings:

- Kabi Kabi First Nation
- Bunya Bunya Country Aboriginal Corporation
- Sunshine Coast Environment Council
- Take Action for Pumicestone Passage
- University of Sunshine Coast
- Wildlife Preservation Society of Queensland Sunshine Coast Branch
- Barung Landcare
- Mooloolah River Waterwatch & Landcare
- Bellvista Community Association
- **Baringa Community Centre**
- **Aura Connected**
- An independent botanist
- An independent fire ecologist/botanist
- Sunshine Coast Regional Council
- Healthy Land and Water.

The continuing good attendance rate and quality of vibrant discussion bear testimony to the on-going value of the ACAG to its participants.

This year the planned annual World Wetland Day in February 2021 was cancelled due to Covid-19 restrictions. ACAG successfully sought funds from the Aura Community Benefit Fund for a community event in 2022, to be delivered through TAPP. The planning for the inaugural Aura Environment Day to be held on 15 May 2022 began in November 2021, replacing World Wetland Day celebrations in February which has proved too early in the school calendar.

Throughout the year the Faunawatch monitoring program has continued for the seventh year, with monitoring expanding from Wurubambi (Little Italy) to include other areas of the Environmental Protection Zone. The principal approach to initial restoration of the Environmental Protection Zone continues to be through natural regeneration, weed management and fire management. Though planned, yet again the cultural burns did not occur in 2021 due to inappropriate weather conditions and Covid-19 complications.

Members of the ACAG this year collaborated to develop content for signage for the walking trail signage to be established through the Blackbutt Forest, over the sedgelands to the Notophyll Vine Forest. This included information on the ecosystems, the flora and fauna incorporating the Faunawatch reports, fire management and other aspects of interest for visitors.





Figure 2-3 and Figure 2-4 ACAG undertaking an EPZ trail walk to develop signage content

2.7 Sediment Basins and Construction Management

During construction, water quality has been managed through a combination of traditional sediment basins and high efficiency sediment basins, with all captured runoff treated to meet the nominated water quality performance criteria outlined in the Water Quality Management Plan. A total of nine, both high efficiency and traditional, sediment basins were installed and were operating during the reporting period.

The design of high efficiency sediment basins is continually being adapted to suit local soil conditions and construction activities. A hybrid design of high efficiency sediment basin has been developed and implemented on site, which is capable of treating runoff continuously during a rainfall event, as well as capturing and storing runoff for treatment following cessation of the rainfall event, as per the design of a traditional sediment basin Figure 2-5. This hybrid design has been implemented to address site specific conditions, particularly the presence of low pH surface runoff and fluctuation of incoming flow rates from large catchments.





Figure 2-5: Hybrid Sediment Basins in Operation

3 Approved Documents

The Conditions of the EPBC Approval required the submission and approval of several Management Plans and Strategies. Documents listed in Table 1 have been submitted to and/or approved by the Minister administering the EPBC Act, in accordance with EPBC 2011/5987 and were in effect during the reporting period. Compliance with the approved documents is reported on within the ACR. Current approved EPBC documents are available from https://www.stockland.com.au/residential/gld/aura/community-resources-and-approvals.

During the duration of the EPBC approval, the name of the government department administering the EPBC Act has changed. The Department of Environment and Energy was in existence from 19 July 2016 to 1 February 2020 and is now known as the Department of Agriculture, Water and the Environment (DAWE). Throughout the compliance assessment, reference is made to the departmental name current at that time.

Table 1: Approved documents in effect during the reporting period

Condition	Document Name	Revision	Applicable Reporting Period	Compliance Assessment
1	Environmental Management Plan	Revision 8 (September 2020) – approved by the Department of Department of Agriculture, Water and the Environment (DAWE) on 2 October 2020 under 'revised management plan, condition 12 of the EPBC approval.	15 January 2021 to 14 January 2022	The Environmental Management Plan comprises three documents: Environmental Management Plan – See Appendix A (Precinct Construction Environmental Management plan) Environmental Engagement Plan – See Appendix A Vegetation Management and Rehabilitation Plan – See Appendix A
2	Environmental Protection Plan 14 July 2015	Revision 2 (July 2015) - Approved by DotEE on 21 August 2015	15 January 2021 to 14 January 2022	Refer to Section 4
		Issue A (May 2020) – Approved by DAWE on 3 June 2020	15 January 2021 to 3 June 2021	
3	Construction Environmental Management Plan	Issue B (May 2021) – Issued and approved by DAWE on 4 June 2021 under 'revised management plan condition' 12 of the EPBC approval.	4 June 2021 to 11 November 2021	See Appendix A
	Management Plan May 2020 Issue C (October 2021) 21 October 2021 under management plan conc approval and approved 2021		12 November 2021 to 14 January 2022	

. Manageme	Water Quality Management Plan	Revision 5, June 2016 – Issued to DotEE on 10 August 2016 under 'revised management plan condition' 12 of the EPBC approval and accepted on 18 August 2016	15 January 2021 to 14 January 2022	See Appendix A
4	J	Revision 10, September 2020 – approved by DAWE on 2 October 2020 under 'revised management plan, condition 12 of the EPBC approval.	15 January 2021 to 14 January 2022	See Appendix A
7	Wallum Sedge Frog Management Plan	Revision F (July 2017) – issued to DotEE on 25 August 2017 under 'revised management plan, condition 12 of the EPBC approval and endorsed on 30 August 2017.	15 January 2021 to 14 January 2022	See Appendix A
		Revision G (May 2020)- Approved by DAWE on 3 June 2020.	15 January 2021 to 14 January 2022	
9	Wallum Sedge Frog Contingency and Offset Strategy	Revision 5 – Submitted to DotEE 15 December 2015 and was accepted on 8 June 2016.	15 January 2021 to 14 January 2022	See Appendix A

EPBC Approval Conditions and Compliance 4

During the reporting period, compliance has been achieved with all conditions of approval and requirements of approved plans. Evidence of compliance with the conditions of EPBC 2011/5987 for the reporting period from 15 January 2021 to 14 January 2022 is provided in Table 2. Evidence of compliance with the requirements of Approved Plans prepared under the EPBC conditions of approval is provided in Appendix A.

Table 2: EPBC Approval Conditions Compliance

Condition Reference Number	Condition	Is the Project Compliant with this Condition	Evidence/Comments
1	Prior to the commencement of the action, the person undertaking the action must submit to the Minister for approval a detailed Environmental Management Plan for the proposed action. The Environmental Management Plan must be submitted to the Minister at least three (3) months prior to the commencement of the action. The Environmental Management Plan must be a standalone document that incorporates specific management actions required to protect matters of national environmental significance. The Environmental Management Plan must include: Potential impacts to matters of national environmental significance Management and mitigation measures to manage: Acid sulfate soils; Sediment and erosion controls; and Pests and weeds. Detail of the objectives, methods, parameters and monitoring strategies to be used; Performance criteria for each set of parameters at which point Corrective actions are required to be implemented; Corrective actions, and/or mechanisms for developing Corrective actions, and the parties responsible for implementing Corrective actions. A vegetation management and rehabilitation plan/strategy	Compliant	Stockland submitted the Environmental Management Plan to DotEE on 6 November 2013, prior to commencement of the action on 15 January 2015. DotEE provided a letter to Stockland on the 26 November 2013 approving the plan, stating that it meets the requirements of Condition 1. The requirements of the Environmental Management Plan have been incorporated into PCEMP (refer to EPBC Condition 3). Appendix A, Table A1 lists all the requirements of the Environmental Engagement Plan and states how the requirements have been met. Appendix A, Table A2 lists the requirements of the Environmental Rehabilitation Plan and states how the requirements have been met.

	An environmental engagement strategy/plan for identifying communication and engagement mechanisms for ensuring community engagement with management practices required to protect matters of national environmental significance; The commencement of the action must not occur until the Environmental Management Plan has been approved by the Minister. The approved Environmental Management Plan must be reviewed by the person undertaking the action within six (6) months of an audit undertaken in accordance with Condition 13. If the Environmental Management Plan is amended following the review, the amended plan must be submitted to the Minister for approval. The approved Environmental Management Plan must be implemented.		
2	Within six (6) months of the commencement of the action, the person undertaking the action must submit to the Minister for approval a detailed Environmental Protection Plan which outlines the actions that will be taken to implement legally binding mechanisms to ensure the protection of the Environmental Protection Zone and Buffer Zones.	Compliant	Stockland submitted the Environmental Protection Plan to DotEE on 14 June 2015, within six months of commencement of the action on 15 January 2015. DotEE reviewed the Environmental Protection Plan, as updated following discussion and consultation, and issued a letter to Stockland on 21 August 2015 approving the July 2015 version of the plan.
3	Prior to the Commencement of the action within each Precinct, the person undertaking the Action must submit to the Minister for approval a detailed Precinct Construction Environmental Management Plan (PCEMP). Each PCEMP must be submitted to the Minister at least three (3) months prior to the Commencement of the action within each Precinct. Each PCEMP must be a standalone document that incorporates specific management actions required for that Precinct, and any Incidental or Associated Works, unless those works are addressed in another PCEMP. Each PCEMP must include: • Details of the timing of construction works including (consistent with the requirements under Condition 7) any compensatory habitat works;	Compliant	Precinct 1 Part Precinct 3/4 and Associated Works Construction Environmental Management Plan (Precinct 1 CEMP) Stockland submitted the Precinct 1 CEMP to DotEE on 12 March 2014. DotEE reviewed the PCEMP, as updated following discussion and consultation, and provided a letter to Stockland on 21 August 2014 approving the version of the plan dated 23 June 2014. Civil construction in Precinct 1 reached Practical Completion in April 2016 and therefore this PCEMP is deemed to no longer in effect.

- Current and detailed maps of the locations of:
- Environmental Protection Zones, no go areas/protected areas where only habitat creation, weed management or rehabilitation will occur;
- Sediment and erosion treatment and prevention devices;
- Prescribed Buffer Zones:
- Development and construction zones;
- Essential services and easements;
- Roads; and
- Fauna protection devices and road crossings/underpasses.
- Potential impacts to Matters of National Environmental Significance;
- Management and mitigation actions required for acid sulphate soils, surface and ground water quality, sediment and erosion controls, vegetation management, and pest and weed management to protect Matters of National Environmental significance;
- The objectives, methods, parameters and monitoring strategies to be used;
- Performance criteria for each set of parameters at which point Corrective actions are required to be implemented;
- Corrective actions, and/or mechanisms for developing Corrective actions, and the parties responsible for implementing Corrective actions.

The Commencement of the action in a Precinct must not occur until the PCEMP for the relevant Precinct has been approved by the Minister, or another PCEMP approved by the Minister includes the proposed works. Approved PCEMPs must be implemented.

Precinct 2 Part Precinct 3/4 and Associated Works Construction Environmental Management Plan (Precinct 2 CEMP)

Stockland submitted the Precinct 2 CEMP to DotEE on 26 March 2015, prior to commencement of the action within Precinct 2 in December 2016. DotEE provided a letter to Stockland on 25 August 2015 approving Revision B of the plan dated May 2015.

The requirements of this plan have been incorporated into the site wide PCEMP (May 2020), approved by DAWE on 3 June 2020.

Appendix A, Table A3 lists all the requirements of the Precinct 2 CEMP and states how the requirements have been met.

Precinct 3-5 and Part Precinct 6 Construction Environmental Management Plan (Precinct 3-5 CEMP)

Stockland submitted the Precinct 3-5 CEMP to DotEE on 9 December 2016, prior to commencement of the action within Precinct 3-5 on 8 January 2018. DotEE provided a letter to Stockland on 21 April 2017 approving Revision A of the plan dated April 2017.

The requirements of this plan have been incorporated into the site wide PCEMP (May 2020), approved by DAWE on 3 June 2020.

Appendix A, Table A4 lists all the requirements of the Precinct 3 – 5 CEMP and states how the requirements have been met.

Precinct 7, 9, 11, 12 and 14 and Parts 6, 8, 10, 13, 15, 16 and 19 and the Western Detention Basin Construction Management Plan (Town Centre and Aura Central CEMP)

Stockland submitted the Town Centre CEMP to DotEE on 7 July 2017, prior to commencement of the action within these Precincts on 10 May 2018. DotEE provided a letter to Stockland on 16 October 2017 approving Revision C of the plan dated October 2017.

	For incidental or Associated Works, measures necessary to protect Matters of National Environmental Significance must be employed, such as erosion and sediment control and the reestablishment of vegetation, in accordance with the approved PCEMP. Note: For clarification Preliminary Works may occur prior to the approval of each PCEMP.		The requirements of this plan have been incorporated into the site wide PCEMP (May 2020), approved by DAWE on 3 June 2020. Appendix A, Table A5 lists all the requirements of the CEMP and states how the requirements have been met.
4	Prior to the commencement of the action, the person undertaking the action must submit to the Minister for approval a Water Quality Management Plan. The Water Quality Management Plan must address the management and monitoring of both groundwater and surface water and must: Outline the baseline water quality data; Set out water quality performance objectives and parameters; Set monitoring and reporting periods; Set out scientifically robust methods for sampling and data collection; Include a risk assessment of any modelling, assumptions and predications used; Identify readily measurable performance indicators and goals and identify performance indicators at which point corrective actions will be taken; Corrective actions, and/or mechanisms for developing corrective actions, and the parties responsible for implementing corrective actions; Include scientifically robust methods for detecting a 10% change in water quality parameters in Bell's Creek and 5% change in water quality in Pumicestone Passage unless an alternate is approved by the Minister; and	Compliant	Stockland submitted the Water Quality Management Plan to DotEE on 12 March 2014, prior to commencement of the action on 15 January 2015. DotEE provided a letter to Stockland on 25 March 2014 approving Revision 3 (February 2014) of the plan, stating that it meets the requirements of Condition 4. The current version of the Water Quality Management Plan is Revision 10 dated September 2020, which was approved by DAWE on 2 October 2020. The Water Quality management Plan was reviewed following completion of the audit in 2021 undertaken in accordance with Condition 13. No amendments are required following the review. Appendix A, Table A6 lists all the requirements of the Water Quality Management Plan and states how the requirements have been met.

	Demonstrate adaptive management mechanisms reflecting contemporary industry best practice are being implemented throughout the period of this approval. The action must not commence until the Water Quality Management Plan is approved by the Minister. The approved Water Quality Management Plan must be reviewed by the person undertaking the action within six months of an audit undertaken in accordance with Condition 13. If the Water Quality Management Plan is amended following the review, the amended plan must be submitted to the Minister for approval. The person undertaking the action must demonstrate that the water quality performance objectives of the Water Quality Management Plan would result in an equivalent or improved environmental outcome over the life of this approval. The approved Water Quality Management Plan must be implemented. Note: For clarification Preliminary Works may occur prior to approval of the Water Quality Management Plan.		
5	Prior to commencement of the action, the person undertaking the action must provide a detailed map to the Department that identifies areas of Wallum Sedge Frog (<i>Litoria olongburensis</i>) habitat that will be destroyed or removed on the subject site.	Compliant	Stockland submitted the Wallum Sedge Frog Management Plan to DotEE on 6 December 2013, prior to commencement of the action on 15 January 2015. Figure 2.2d of the Wallum Sedge Frog Management Plan includes a map showing the area of Wallum Sedge Frog habitat to be destroyed or removed from the subject site. DotEE issued a letter to Stockland on 10 December 2013 confirming that Condition 5 of the approval has been satisfied. The latest version of Figure 2.2d (April 2022) is provided in Appendix B.
6	The Person undertaking the action must not destroy or remove more than 152 ha of Wallum Sedge Frog habitat on the subject site as set out in the map provided in Condition 5 of this approval.	Compliant	At the end of the ACR reporting period, 64.72 ha of Wallum Sedge Frog habitat has been removed. A summary of Wallum Sedge

			Frog habitat created, retained and removed is provided in Appendix C.
7	To minimise and compensate for the loss of a maximum 152 ha Wallum Sedge Frog (<i>Litoria olongburensis</i>) habitat at the subject site, the person undertaking the action must establish created compensatory habitat for the Wallum Sedge Frog within the subject site in accordance with the Wallum Sedge Frog Management Plan. The created compensatory habitat must be established in stages, commensurate with the area of habitat destroyed or removed through the construction of precincts and must reach a minimum of 152 ha, prior to completion of construction of the Development.	Compliant	A pre-construction Wallum Sedge Frog habitat survey has been undertaken, in accordance with the methods outlined in the Wallum Sedge Frog Management Plan to confirm the extent of Wallum Sedge Frog habitat to be removed under each approved precinct Construction Environmental Management Plan (CEMP). A summary of Wallum Sedge Frog habitat removed, retained and created in each precinct is provided in Appendix C. Creation of Wallum Sedge Frog ponds in the northern, central and southern frog corridors have been completed in advance of construction in the relevant precincts. Compensatory habitat will continue to be created in line with the Environmental Rehabilitation Plans. Photos of the completed frog ponds are provided in Figure 2-2.
8	Prior to the commencement of the action the person undertaking the action must develop and submit to the Minister for approval a Wallum Sedge Frog Management Plan to monitor and manage the Wallum Sedge Frog (<i>Litoria olongburensis</i>) population at the Subject Site including its use of the Created Compensatory Habitat within the Subject Site. The Wallum Sedge Frog Management Plan must be developed by an Appropriately Qualified Ecologist. The Wallum Sedge Frog Management Plan must include: • a review of the existing baseline <i>L. olongburensis</i> population and distribution within the Subject Site; • a scientifically robust methodology for <i>monitoring L. olongburensis</i> population and Created Compensatory Habitat success within the Subject Site;	Compliant	Stockland submitted the Wallum Sedge Frog Management Plan to DotEE on 6 December 2013, prior to commencement of the action on 15 January 2015. DotEE issued Stockland a letter on 10 December 2013 approving Revision B of the plan, stating that it meets the requirements of Condition 8. The current version of the Wallum Sedge Frog Management Plan is Revision G (May 2020) which was approved by DAWE on 3 June 2020. The Wallum Sedge Frog Management Plan was reviewed following completion of the audit in 2021 undertaken in accordance with Condition 13. No amendments are required following the review. Appendix A, Table A 5 lists the requirements of the Wallum Sedge Frog Management Plan and states how the requirements have been met.

- commitment to the construction of habitat ponds for the L. olongburensis concurrent with the commencement of works within each precinct;
- a L. olongburensis population and Created Compensatory
 Habitat monitoring program with readily measurable
 objectives, performance indicators and scientifically robust
 Success Criteria;
- · timeframes for reporting and implementation;
- Corrective Actions, and/or mechanisms for developing Corrective Actions, and the parties responsible for implementing Corrective Actions;
- a requirement for pre-construction surveying of the Subject
 Site by an Appropriately Qualified Ecologist immediately prior
 to the removal of any identified area/s of *L. olongburensis*habitat to record the size of the area to be
 destroyed/removed by the proposed action. This information
 must be included as a reporting requirement of the Wallum
 Sedge Frog Plan;
- an outline of the measures that will be undertaken to ensure that the Created Compensatory Habitat will be protected in perpetuity;
- funding to at least \$0.5 million (2013 dollars, indexed to the Consumer Price Index and excluding GST) over 10 years from the Commencement of the Action, for priority actions identified in the Wallum Sedge Frog Management Plan.

The action must not commence until the Wallum Sedge Frog Management Plan is approved by the Minister. The approved Wallum Sedge Frog Management Plan must be reviewed by the person undertaking the action within six (6) months of an audit undertaken in accordance with Condition 13. If the Wallum Sedge Frog Management Plan is amended following the review, the amended plan must be submitted to the Minister for approval. The

	approved Wallum Sedge Frog Management Plan must be implemented. Note: For clarification Preliminary Works may occur prior to approval of the Wallum Sedge Frog Management Plan.		
9	Within one (1) year of the commencement of the action, the person undertaking the action must prepare and submit a detailed <i>L. olongburensis</i> Contingency and Offset Strategy (including offsets in accordance with the department's Environmental Offset Policy) that will be implemented if the created compensatory habitat does not meet the defined success criteria.	Compliant	Stockland submitted the <i>L. olongburensis</i> Contingency and Offset Strategy to DotEE on 15 December 2015, within one year of commencement of the action on 15 January 2015. DotEE issued a letter to Stockland on 8 June 2016 stating that it meets the requirements of condition 9. Appendix A, Table A 6lists the requirements of the 'Wallum Sedge Frog (<i>L. olongburensis</i>) Contingency and Offset Strategy' and states how the requirements have been met.
10	The person undertaking the action must implement the following buffer zones at the subject site: the Riparian Corridor; the Frog Zone; the Frog Buffer; and the Lifestyle Buffer. Activities in accordance with table 2.4 of the approved Wallum Sedge Frog Management Plan, required under condition 8, are permitted in the Buffer Zones.	Compliant	The buffer zones listed have been implemented as shown on the design drawings provided in the PCEMP.
11	The person undertaking the action must not provide creek access within the Riparian Corridor.	Compliant	No creek access has been provided for under the master plan layout. Landscaping has been undertaken to deter inappropriate activities or access to the Environmental Protection Zone, which includes the Riparian Corridor. Measures include:

			 Dense planting with endemic species at the verge of the Environmental Protection Zone and the adjacent development to restrict access Signage in specific locations to educate the public on the importance of the conservation areas and to restrict access Fencing in specific locations to restrict access.
12a	The person taking the action may choose to revise a management plan or program approved by the Minister under conditions 1, 3, 4 and 8 without submitting it for approval (including approval under section 143A of the Environment Protection and Biodiversity Conservation Act, 1999 (cth)), if the taking of the action in accordance with the revised plan or program would not reduce the ability to identify or measure any impact of the action and would not be likely to have a new or increased impact. If the person taking the action makes this choice they must: Notify the Department in writing that the approved plan or program has been revised and provide the Department with: An electronic copy of the revised pan or program; an explanation of the differences between the revised plan or program and the approved plan or program; and the reasons the person taking the action considers that taking the action in accordance with the revised plan or program would not be likely to have a new or increased impact. Declare in writing a date on which the revised plan or program will first be implemented must be at least 28 days after sub-condition 12a is satisfied unless a lesser period is approved by the Minister.	Compliant	 The following approved plans have been updated under the 'revised management plan condition' during the reporting period: Construction Environmental Management Plan (Issue B), accepted by the Department on 4 June 2021. Construction Environmental Management Plan (Issue C), accepted by the department on 12 November 2021.
12b	The person taking the action may revoke their choice under condition 12a at any time by giving such notice, the person taking	Not applicable	No request has been made to revoke an approved plan.

	the action must implement the plan or program previously submitted for approval and approved by the Minister.		
12c	 If the Minister gives a notice to the person taking the action that the Minister is satisfied that the taking of the action in accordance with the revised plan or program would be likely to have a new or increased impact, then: Condition 12 a does not apply, or ceases to apply, in relation to the revised plan or program; and The person taking the action must implement the plan or program previously submitted for approval and approved by the Minister. To avoid doubt, this condition does not affect any operation of sub-conditions 12 a and 12 b in the period before the day the notice is given. At the time of giving the notice the Minster may also notify that, for a specified period of time, sub-condition 12 a does not apply for one or more specified plans or programs required under the approval. 	Not applicable	All approved plans have been implemented until a varied plan has been approved by the department in accordance with Condition 12.
13	Unless otherwise agreed to in writing by the Minister, within three (3) months of every three (3) year anniversary of the commencement of the action, for the first nine (9) years from the commencement of the action and then within three (3) months of every five (5) year anniversary thereafter until the cessation of the action, the person undertaking the action must ensure that an independent audit of compliance with the conditions of approval and all management plans, reports, strategies and methods is conducted. For each independent audit, the independent auditor must be approved by the Minister and the audit criteria must be agreed to by the Minister prior to the commencement of the audit. The person undertaking the action must submit an audit report to the Minister for approval within three (3) months of the date of	Compliant	2015-2017 Independent Audit of Compliance Stockland submitted the proposed audit criteria and methodology to DotEE for approval on 8 May 2018. DotEE issued a letter to Stockland on 22 May 2018 approving the proposed audit criteria and methodology and stating that the audit report is due to be submitted within 12 weeks from the date of the letter (22 August 2018). Stockland submitted the independent audit to DotEE on 14 August 2018. No non-compliance items were found during the audit process.

	completion of the audit, identifying any remedial actions that have been taken in response to recommendations identified by the independent auditor, with any proposed changes to any management plan, report, strategy or method to be included.		2018 – 2021 Independent Audit of Compliance Stockland submitted the proposed audit criteria and methodology to DotEE for approval on 9 June 2021. DotEE issued a letter to Stockland on 2 July 2021 approving the proposed audit criteria and methodology and stating that the audit report is due to be submitted within 6 months from the date of the letter being 2 January 2022. Stockland submitted the independent audit to DotEE on 20 October 2021. No non-compliance items were found during the audit process. The next three-year audit is scheduled for 2024.
14	Within three (3) months of every twelve (12) month anniversary of the commencement of the action (and until 12 months after the cessation of the action), the person undertaking the action must publish a report on their website, for the duration of the project, addressing compliance with the conditions of this approval over the previous twelve (12) months, including implementation of any management plans, reports, strategies and methods as specified in the conditions. Within five (5) days after publication, the person undertaking the action must provide the Minister with a copy of the report. Non-compliance with any of the condition of this approval must be reported to the Minister within two (2) business days of becoming aware of the non-compliance.	Compliant	The 2015/2016 ACR was published on Stockland's Aura website on 24 March 2016, DotEE was notified on this date. The 2016/2017 ACR was published on Stockland's Aura website on 11 April 2017, DotEE was notified on this date. The 2017/2018 ACR was published on Stockland's Aura website on 5 April 2018, DotEE was notified on this date. The 2018/2019 ACR was published on Stockland's Aura website on 15 April 2019, DotEE was notified on this date. The 2019/2020 ACR was published on Stockland's Aura website on 14 April 2020, DAWE was notified on this date. The 2020/2021 ACR was published on Stockland's Aura website on 14 April 2020, DAWE was notified on this date. The 2021/2022 ACR is the subject of this report.

Appendix A Requirements of Approved Plans

The Environmental Engagement Plan

The Environmental Engagement Plan outlines measures to communicate and engage with the community on management practices to protect matters of national environmental significance. The Environmental Engagement Plan seeks to achieve on-going participation in and ownership of the project's environmental objectives and obligations through two primary strategies:

- Establishment of an independent community group such as a Landcare Group
- Provision of an Environmental Education Programs.

The focus of reporting for this ACR is to provide an update on the progress of these two primary engagement strategies.

Table A 1: Approved documents in effect during the reporting period (Revision 8, September 2020)

Section	ld.	Condition	Is the Project Compliant with this Condition	Evidence/Comments
Table B1.7	EEP-1	Establishment of an independent community group such as a Landcare Group	Compliant	 The Caloundra South Community Advisory Stewardship Group was established in 2014 and involves numerous community organisations that work together to identify and optimise community land care opportunities within Caloundra South. The Caloundra South Community Advisory Group meets at least twice a year and has undertaken the following initiatives throughout the reporting period: A community awareness-raising event held to celebrate World Wetlands Day planned for February 2021 was cancelled due to Covid-19 restrictions. The group has continued to implement community lead rehabilitation activities throughout the conservation areas including fauna monitoring. A local Landcare group (through Aura Connected) is intended to be established once sufficient demand has been

APPENDICES

				 established within the community to sustain a land care group. Funds were successfully sought from the Aura Community Benefit Fund for a community event in 2022, to be delivered through Take Action for Pumicestone Passage (TAPP).
Table B1.7	EEP-2	Provision of Environmental Education Programs	Compliant	 Environmental education programs developed to date include: Residents welcome pack providing information on Aura including environmental and cultural heritage values, community programs, emergency preparedness checklist and tips for sustainable living. Factsheets available on the Aura website on topics including integrated water management; water smart homes; creating smart gardens and being energy and waste smart.

Vegetation Management and Rehabilitation Plan

The Vegetation Management and Rehabilitation Plan outlines the overarching rehabilitation and enhancement strategy for the Environmental Protection Zone and riparian zones across the site. The Vegetation Management and Rehabilitation Plan identifies Habitat Management Units (HMUs) across the site and prescribes broad treatments types, within a strategic and site wide context, intended to achieve the overall objectives of the plan. Further detail of the treatment types is provided in precinct level Environment Rehabilitation Plans, which are prepared prior to the commencement of subdivision works in each precinct. This ACR documents how the Vegetation Management and Rehabilitation Plan have been implemented during the reporting period.

Table A 2: Compliance Assessment of the Vegetation Management and Rehabilitation Plan (Revision 8, September 2020)

Section	ld.	Condition	Is the Project Compliant with this Condition	Evidence/Comments
All	VM-1	Environmental Rehabilitation Plans will be prepared to further detail rehabilitation requirements in each Precinct, and will be developed in accordance with, and to achieve the objectives and performance indicators outlined in the Vegetation Management and Rehabilitation Plan. Environmental Rehabilitation Plans will be prepared prior to commencement of subdivision works in each precinct.	Compliant	The requirement to prepare and implement an Environmental Rehabilitation Plan for each Precinct is secured in the State Reconfiguration of a Lot approval. Environmental Rehabilitation Plans are required to be prepared in accordance with, and to achieve the objectives and performance indicators outlined in, the Vegetation Management and Rehabilitation Plan. In accordance with the requirements of the Approved Environmental Protection Plan and Conservation Infrastructure Agreement, implementation of each Precinct Environmental Rehabilitation Plan must commence within 12 months of registration of the first plan of subdivision and is to reach On Maintenance within 2 years after the registration of the final Plan of Subdivision for the last Precinct identified in the HMU Precinct Stage. A summary of Environmental Rehabilitation Plans in effect during the reporting period are outlined below. Precinct 2 (Stage 2) The Precinct 2 Environmental Rehabilitation Plan was approved by Economic Development Queensland on 27 May 2016. Civil subdivision works commenced in Precinct 2 on 18 May 2016. The first plan of subdivision was registered on 12 October 2016 and were completed in 2021.

The Precinct 2 Environmental Rehabilitation Plan outlines management and monitoring requirements for 14 HMU's encompassing 97.4 ha. Environmental rehabilitation treatments to be applied include remnant enhancement, assisted regeneration and reconstruction as well as the creation and augmentation of Wallum Sedge Frog habitat.

As per the requirements of EPBC 2011/5987 Condition 7, Wallum Sedge Frog ponds were created in the frog zone of Precinct 2 in advance of commencement of construction of the development within this Precinct. A total of 22.03 ha of Wallum Sedge Frog habitat has been created within the Frog Zone, Frog Buffer and Riparian Zone.

Revegetation and rehabilitation of the first two phases of Precinct 2 conservation lands achieved Practical Completion on 5 April 2018 and went off maintenance on 29 July 2021.

The remaining conservation lands under the Precinct 2 ERP achieved Practical Completion on 11 December 2020, signifying commencement of the initial 3 year 'on maintenance period'. No other habitat areas have reached On Maintenance.

Precinct 3 – 5 (Stage 3)

The Precinct 3-5 Environmental Rehabilitation Plan was approved by Economic Development Queensland on 6 September 2017 and Civil subdivision works commenced in Precinct 3-5 on 8 January 2018. The first plan of subdivision in Precinct 3-5 was registered on 7 August 2018. Civil subdivision works are continuing.

The Precinct 3-5 Environmental Rehabilitation Plan outlines management and monitoring requirements for 13 Habitat Management Units encompassing 50.1ha. Environmental rehabilitation treatments to be applied include remnant enhancement and assisted regeneration as well as the creation and augmentation of Wallum Sedge Frog habitat.

Implementation of the Precinct 3-5 Environmental Rehabilitation Plan commenced in August 2019, within 12 months of registration of the first plan of subdivision. As per the requirements of EPBC 2011/5987 Condition 7, Wallum Sedge Frog ponds were created in the Frog Zone and Frog Buffer in advance of commencement of construction of the development within this Precinct

A total of 8.86 ha of Wallum Sedge Frog habitat is being progressively rehabilitated within the Frog Zone, Frog Buffer and Riparian Zone. Rehabilitation works are continuing.

Precinct 7 - 9 (Stage 4)

The Precinct 7-9 Environmental Rehabilitation Plan was submitted to Economic Development Queensland on 22 September 2020 and was approved in August 2021. Civil construction commenced in December 2020. The first plan of subdivision has not yet been registered.

Precinct 10-12 (Stage 5)

The Precinct 10-12 Environmental Rehabilitation Plan was submitted to Economic Development Queensland on 22 June 2018 and was approved on 13 May 2019. Civil construction commenced in Precinct 10-12 on 31 July 2018.

The precinct 10-12 Environmental Rehabilitation Plan outlines management and monitoring requirements for 11 Habitat Management Units encompassing approximately 153 ha.

Environmental rehabilitation treatments to be applied include remnant enhancement and assisted regeneration as well as the creation and augmentation of Wallum Sedge Frog habitat.

The first plan of subdivision in Precincts 10-12 occurred on 20 March 2019. Civil subdivision works are continuing.

Implementation of the Environmental Rehabilitation Plan

APPENDICES

commenced in January 2020, within 12 months of registration of the first plan of subdivision.

A total of 58.30 ha of Wallum Sedge Frog habitat has been created in the Frog Zone, Frog Buffer and Riparian Zone of the southern bank of Bells Creek north in advance of commencement of construction in these precincts. Rehabilitation works are continuing.

Precinct Construction Environmental Management Plan

The PCEMP is a standalone document that details precinct specific actions to manage environmental aspects and risks associated with the construction of the Project. Addendums with information regarding specific precinct mitigation or management measures have been attached to the PCEMP. This ACR will report on how the performance criteria, management measures, monitoring, corrective action and reporting requirements of the PCEMP have been complied with during the reporting period. This ACR reports on compliance with Issue B of the PCEMP dated May 2020.

Table A 3: Compliance assessment of the PCEMP (Revision B, May 2020)

Section	ld.	Condition	Is the Project Compliant with this Condition	Evidence/Comments
Erosion and Sediment Control	PCEMP - ESC 1	The following water quality performance criteria will be achieved prior to the dewatering or surcharging of sediment basins: pH 6.5 to 8.5, if groundwater is passed through the sediment basins, then the pH of the discharged water can be less than 6.5, providing it is within the range from that reported within the WSFMP (2015) – a pH range of between 4 and 5 Dissolved Oxygen (DO) > 80% saturation; Total Suspended Solids (TSS) less than 50 mg/L, or the equivalent turbidity; Nutrients (nitrogen and phosphorus) to be managed through normal erosion and sediment control practices; Discharge turbidity offsite to be less than 10% of the upstream turbidity monitor for up to and including the design rainfall event. Discharge of construction related stormwater runoff is able to enter conservation corridor zones provided it meets the above water quality	Compliant	All active precincts Prior to the dewatering of sediment basins, all captured runoff was treated to meet the nominated water quality performance criteria for all rain events up to and including the design rainfall event. Sediment basin water quality monitoring results are provided in the Construction Contractors' Monthly Environment Report. Turbidity at Bells Creek North and Bells Creek South sites and the Bruce Highway culverts remained within permitted limits of no more than 10% above the upstream site at most times during the reporting period. No exceedances were caused by development related impacts up to and including the design rainfall event (77 mm over a 5 day period).

	parameters and is contained within a defined channel that directly connects to a receiving water body (Lamerough Creek, Bells Creek North, Bells Creek South).		
PCEMP - ESC 2	If during a rain event, the above discharge criteria have been exceeded, and downstream water quality are within the required criteria, then no further corrective action is required. If performance criteria have been exceeded, then corrective actions are to be implemented refer section 5.1.5.	Compliant	All active precincts Prior to the dewatering of sediment basins, captured runoff was treated to meet the nominated water quality performance criteria up to and including the design rainfall event. Sediment basin water quality monitoring results are provided in the Construction Contractors' Monthly Environment Report.
PCEMP - ESC 3	All testing is to be in accordance with the Water Quality Management Plan approved on January 2016, or latest approved version.	Complaint	All precincts All water quality testing has been undertaken in accordance with the Water Quality Management Plan.
PCEMP - ESC 4	Design erosion and sediment controls in accordance the Best Practice Erosion and Sediment Control Guidelines (IECA, 2008) with guidance from the Manual for Erosion and Sediment Control Version 1.2 (Sunshine Coast Regional Council 2008).	Complaint	All active precincts Erosion and Sediment Control Plans have been prepared in accordance with the IECA guidelines and the Sunshine Coast Regional Council Manual for Erosion and Sediment Control.
PCEMP - ESC 5	Conservation areas will be clearly identified and protected from construction activity through signage, barriers or other appropriate measures. All construction activities will occur within specified construction areas, as advised by the Superintendent.	Compliant	All active precincts As reported in the Superintendent Monthly Progress Reports and Construction Contractors' Monthly Environment Reports, the clearing area was surveyed, and all protected vegetation and conservation areas were demarcated with flagging tape and "no go" signage prior to commencement of clearing. There are no known instances of unplanned clearing in conservation areas.

PCEMP - ESC 6	Areas of soil disturbance will be minimised wherever possible.	Compliant	All active precincts This requirement is noted in the Construction Contractor's CEMP. Construction sequencing has been planned to minimise the area of disturbance.
PCEMP - ESC 7	Construction activities will be staged in order to reduce the area of soil exposed at any time.	Compliant	All active precincts Construction activities have been staged and are reported in the Superintendent Monthly Progress Reports and Construction Contractors' Monthly Environment Reports.
PCEMP - ESC 8	All areas within the site will be stabilised within 5 days of earthworks completion. Stabilisation will consist of both short term and long-term stabilisation.	Compliant	All active precincts Stabilisation works and monitoring of groundcover are reported in the Construction Contractors' Monthly Environment Reports. Disturbed areas have been progressively stabilised with the required treatment.
PCEMP - ESC 9	Divert clean flows around works areas and divert dirty flows for treatment prior to discharge. All cut-off drains will be designed to both convey and be structurally stable for the 10-year ARI event. The quality of any stormwater discharge resulting from the construction works will be tested to confirm parameters performance criteria are met, before discharge to the receiving environment. No diversion flows will enter Wallum Sedge Frog (WSF) breeding habitat	Compliant	All active precincts As per approved ESC plans, clean water flows are diverted away from the works zone via clean water drains and extremities bunds. Within the construction site, dirty water drains direct flows to sediment basins for treatment. Releases from sediment basins have met the nominated water quality criteria prior to discharge up to and including the design rainfall event.
PCEMP - ESC 10	Stockpiles are located within the area of disturbance, and away from any waterways or drainage channels with appropriate erosion and sediment control measures installed and maintained. Stockpile batter will be maintained at	Compliant	All active precincts

	a slope of no greater than 1:1 and the height should be no greater than 2m.		This requirement is noted in the Construction Contractor's CEMP. Stockpiles on site have been established in accordance with these requirements.
PCEMP - ESC 11	Sediment fences will be installed to provide further protection and retention of runoff from disturbed areas. These will be strategically placed along contours and will include overflow weirs to prevent both scour and failure of the devices. Earthen bunds/drains may be used as an alternative technique subject to an assessment of their suitability in relation to location and catchment characteristics.	Compliant	All active precincts Sediment fences have been generally installed in accordance with Erosion and Sediment Control Plans.
PCEMP - ESC 12	High efficiency and traditional sediment basins will be installed on site to capture all runoff from disturbed areas throughout construction. Traditional sediment basins will be designed in accordance with the Manual for Erosion and Sediment Control (SCRC 2008) and will have a design rainfall depth of 77mm over a 5-day period. High efficiency basins will be designed to treat storm events 0.5 times the peak 1-year ARI discharge. All captured runoff shall be treated (flocculated) and discharged within 5 days of the cessation of the rain event.	Compliant	All active precincts High efficiency and traditional sediment basins have been installed as per the Erosion and Sediment Control Plans. All high efficiency and traditional sediment basins have been designed and operated in accordance with the nominated requirements of the PCEMP in effect at the time the activity was undertaken.
PCEMP - ESC 13	Regular monitoring of all erosion and sediment control measures will be undertaken by the	Compliant	All active precincts Construction Contractors complete environment checklists to record the effectiveness of erosion and sediment controls on a

Principal Contractor and Superintendent including:

Daily inspections of all ESC measures;

Daily inspection of the road network for evidence of sediment being deposited external to the site;

Inspection of all ESC control measures after major rain events (greater than 25 mm in 24 hours);

Daily measurement of sediment basin turbidity, pH, Electrical Conductivity (EC) and Dissolved Oxygen (DO) within sediment basins;

Weekly measurements of TSS and nutrients at the primary discharge points;

Rainfall will be recorded at 9 am each working day; and

Real time turbidity monitoring at basin outlet.

Water quality testing of any indirect stormwater runoff entering the foraging areas of the WSF habitat

At the cessation of use of temporary sediment control measures, natural runoff from the stabilised catchment is to be within the discharge limits specified in section 5.1.2 or, will not adversely impact the water quality in the receiving environment as confirmed by the relevant parties.

Receiving water quality monitoring is also undertaken by Stockland in accordance with the approved QWQMP.

daily and weekly basis and after major rain events. Monitoring results are recorded in the Construction Contractors' Monthly Environment Reports. Releases from sediment basins have met the nominated water quality criteria prior to discharge up to and including the design rainfall event.

PCEMP - ESC 14	Temporary sediment control measures incl. sediment basins can be decommissioned provided greater than 70% groundcover is to be achieved in the catchment through measures such as permanent landscape treatments, roads and roofs or temporary measures such as hydromulch with the design intent for permanent vegetative cover.	Compliant	All active precincts This requirement is included in Construction Contractor's Erosion and Sediment Control Plans and CEMP. Erosion and sediment controls remain in place in areas where stabilisation has not yet occurred, as per the ESC plan.
PCEMP - ESC 15	If the performance Criteria are exceeded, the following corrective actions are required: The Principal Civil Contractor shall inspect all temporary erosion and sedimentation controls. Any defects revealed by such inspections shall be rectified immediately and these works shall be cleaned, repaired and augmented as required, to ensure effective erosion and sedimentation control thereafter. The Principal Civil Contactor shall review the erosion and sediment control strategy, identify opportunities for improvement of the strategy.	Compliant	All active precincts Construction Contractors inspect erosion and sediment controls daily, weekly, prior to rainfall and following rainfall of >25 mm/24 hrs. Inspection checklists are included in the Construction Contractors' Monthly Environment Reports. The Construction Contractor prepares a report following a major rainfall event, outlining the effectiveness of ESC in place and the need for corrective actions.
PCEMP - ESC 16	Onsite documentation must be held whereby a record of daily inspection documentation is kept, including but not limited to: Monthly environmental compliance reports (ECR) to address erosion and sediment control measures and events resulting from significant rainfall (see above) A log of the effectiveness of the erosion and sediment control measures will be maintained	Compliant	All active precincts All environmental reporting requirements are included in the Construction Contractors' Monthly Environment Reports.

		Daily inspections of all erosion and sediment control measures Rectification of defect items Onsite water quality testing results Real time turbidity monitoring documentation.		
Groundwater	PCEMP - GW 1	Discharges of surface water from the site (that could be groundwater affected) are managed and released in accordance with surface water quality discharge standards	Compliant	All active precincts Prior to the dewatering of sediment basins, all captured runoff was treated to meet the nominated water quality performance criteria.
	PCEMP - GW 2	Sediment basins to be dewatered within 5 days	Compliant	All active precincts Sediment basins have been used for dust suppression or treated to meet the nominated water quality criteria. Where practicable sediment basins were dewatered generally within 5 days of cessation of the rain event.
	PCEMP - GW 3	Acidity and/or dissolved metals are not to be conveyed off of the site through groundwater as a result of the development above what is considered to be natural variability	Compliant	All active precincts Groundwater monitoring is conducted in accordance with the requirements of the Water Quality Management Plan. Groundwater monitoring results have not indicated that construction related impacts on groundwater have occurred.
	PCEMP - GW 4	Spills or other contaminant releases that could affect groundwater quality are avoided or otherwise treated immediately.	Compliant	All active precincts The Construction Contractors' CEMPs outlines spill response procedures and provides control measures, monitoring and reporting requirements for the use of hazardous chemical on site. Large spills (greater than 20L) are reported through the incident report form and included in the Construction

			Contractors' Monthly Environment Reports. During the reporting period there were no large spills recorded.
PCEMP - GW 5	No drainage of retained or created Wallum Sedge Frog breeding habitat	Compliant	All active precincts There has been no drainage of any created or retained Wallum Sedge Frog breeding habitat. Monitoring of Wallum Sedge Frog habitat has been conducted in accordance with the WSFMP. Refer to Table A 5, WSF-26 for monitoring results.
PCEMP - GW 6	To minimise potential negative impacts to groundwater quality, the following management structure will apply in order of preference: Avoid Reduce Re-use Treat Dispose	Compliant	All active precincts Where possible, groundwater has been avoided by keeping excavations above the groundwater table. All groundwater encountered during construction works was managed in accordance with the groundwater management hierarchy and was re-used onsite for dust suppression or treated to meet the nominated water quality criteria and discharge from site.
PCEMP - GW 7	All bores within catchments with active construction works will be sampled on a biannual basis, up to and for 12 months after active development works are completed in respective catchments.	Compliant	All active precincts Biannual groundwater monitoring is conducted in accordance with the requirements of the Water Quality Management Plan and results are reported within the Annual Water Quality Monitoring Report.
PCEMP - GW 8	All Sentinel and Control bores within catchments where there are active construction activities occurring will be sampled on a monthly basis.	Compliant	All active precincts Monthly groundwater monitoring is conducted in accordance with the requirements of the Water Quality Management Plan and results are reported on a monthly basis and compiled within the Annual Water Quality Monitoring Report.

PCEMP - GW 9	Construction bores within catchments where construction activities are occurring and which are in close proximity (i.e. within 500 m) to areas of active development works will be sampled on a monthly basis.	Compliant	All active precincts Monthly groundwater monitoring is conducted in accordance with the requirements of the Water Quality Management Plan and results are reported on a monthly basis and compiled within the Annual Water Quality Monitoring Report.
PCEMP - GW 10	Following the detection of an exceedance of a trigger level, corrective actions to be implemented may include: Review of site construction management practices; Localised filling or excavation works to adjust land elevations; Review of current and planned filling and excavation works; Changes to proposed re-vegetation and ecological enhancement strategies; Review of site surface water management devices (WSUD) and stormwater harvesting practices; Detection and remediation of spills or other contaminant releases (if groundwater quality is detected as being affected); or Review and amendment of acid sulphate soil management practices in the context of unusually low groundwater pH or the presence of dissolved metals at downstream monitoring locations.	Compliant	All active precincts Groundwater monitoring results have not indicated that construction related impacts on groundwater have occurred requiring implementation of corrective actions.

Acid Sulfate Soils	PCEMP - ASS 1	Management and testing of ASS are to be in accordance with the Guidelines for sampling and Analysis of Lowland Acid Sulfate Soils in Queensland (C.R. Ahern et. Al. 1998), or the most recent version, or most recent version and the Queensland Acid Sulfate Soil Technical Manual Soil Management Guidelines. Management approaches to Acid Sulfate Soils are to be assessed on a case specific basis on advice from specialist consultants. Management methodology is to be approved in writing by the Construction Superintendent.	Compliant	All active precincts ASS sampling undertaken prior to commencement of bulk earthworks indicated a low ASS risk in the areas being worked (Douglas Partners, 2014). The Construction Contractors' CEMPs include the requirement for ASS to be monitored on a risk-based approach. Results of ASS monitoring are reported in the Construction Contractors' Monthly Environment Reports. Management of ASS and potential ASS has generally been conducted in accordance with the Queensland Acid Sulfate soil Technical Manual (2014).
	PCEMP - ASS 2	Minimise areas of excavation under RL 5.0 m (AHD) where greater concentrations of acid sulfate soils could be present.	Compliant	All active precincts The extent of excavation below the RL 5.0 m AHD contour has been minimised, as evidenced in the CEMPs. Excavations in areas below the RL 5.0 m AHD are largely limited to trunk sewer works.
	PCEMP - ASS 3	During construction, where acid sulfate soils are expected to be encountered, progressive testing of soils to determine if presents of acid sulfates are present in the soils. Testing to be completed by an appropriately qualified geotechnical engineer. Remediation of acid sulfate soils to be determined by a qualified geotechnical engineer and in accordance with the Guidelines for sampling and Analysis of Lowland Acid Sulfate Soils in Queensland (C.R. Ahern et. Al. 1998) or the most recent version.	Compliant	All active precincts The Construction Contractors' CEMPs include the requirement for ASS to be monitored daily and in conjunction with any excavation works below the RL 5.0 m AHD. Results of ASS monitoring are reported in the Construction Contractors' Monthly Environment Reports. Management of ASS and potential ASS has generally been conducted in accordance with the Queensland Acid Sulfate soil Technical Manual (2014).
	PCEMP - ASS 4	Monitoring requirements for ASS are as follows:	Compliant	All active precincts ASS sampling undertaken prior to commencement of bulk earthworks indicated a low ASS risk in the areas being worked

		Acid sulphate testing to be completed on areas below 5 m AHD and other areas expected to contain ASS; Completion of daily pH testing of site water and sediment pond water to ensure no downstream impact.		(Douglas Partners, 2014). The Construction Contractor's CEMP includes the requirement for ASS to be monitored daily and in conjunction with any excavation works. Results of ASS monitoring are reported in the Construction Contractors' Monthly Environment Reports.
	PCEMP - ASS 5	Corrective actions following the detection of an acid sulphate soils may include: Review of ASS testing procedures; Isolation and separation of effected stockpile material. Ensuring that protection against overland flows and containment of stockpile runoff is achieved; and Treatment of fill or trench material to be determined by and appropriately qualified geotechnical engineer. Implement corrective actions for WSF habitat in accordance with Section 5.4.5.	Compliant	All active precincts ASS sampling undertaken prior to commencement of bulk earthworks indicated a low ASS risk in the areas being worked (Douglas Partners, 2014). The Construction Contractor's CEMP includes the requirement for ASS to be monitored daily and in conjunction with any excavation works. Results of ASS monitoring are reported in the Construction Contractors' Monthly Environment Report, including any corrective actions required.
Wallum Sedge Frog	PCEMP - WSF 1	Establish and maintain WSF movement corridor along the Bells Creek North, Bells Creek South and Lamerough Creek, incorporating recreation of WSF foraging and movement habitat, during the construction	Compliant	All active precincts Wallum Sedge Frog movement corridors are shown on design drawings and are being progressively established and maintained in accordance with the WSFMP and Vegetation Management and Rehabilitation Plan.
	PCEMP - WSF 2	Establish and maintain a minimum 30m buffer between created or retained frog breeding ponds and water sensitive urban design systems. Where a 30 m buffer cannot be established, construction and development stormwater	Compliant	All active precincts Construction ESC plans have been prepared to ensure that Wallum Sedge Frog breeding habitat is not adversely impacted by stormwater by adopting a 30 m setback or physical separation using bunds and/or swales.

	discharges will be prevented from discharging to WSF Breeding habitat. This will be achieved by constructing and maintaining swale drains and bunds to ensure no discharge of construction area surface waters to WSF breeding habitat. Additionally, when this buffer cannot be achieved, the pH of waters within the swale drains must be less than 6, preferably between 4-5.		A senior ecologist has reviewed ESC plans and conducted a site inspection to check the suitability of the proposed design, with respect to the location of Wallum Sedge Frog habitat, to ensure that impacts are minimised and the required set back or physical separation is achieved. During construction, all water released from sediment basins has met the nominated water quality criteria prior to discharge up to and including the design rainfall event. Monitoring results are provided in the Construction Contractors' Monthly Environment Reports.
PCEMP - WSF 3	The buffer is to be planted with semi-erect semi- aquatic emergent vegetation consistent with species common in existing habitats on site.	Compliant	All active precincts Rehabilitation works in the Frog Zone and Frog Buffer are being progressively undertaken as part of implementation of the Environmental Rehabilitation Plans.
PCEMP - WSF 4	All stormwater runoff from the development and discharge from the WSUD systems up to 5 year ARI event will be directed around created and retained WSF breeding ponds (to maintain pH, ensure habitat stability and limit introduction of competitor/predatory species).	Compliant	All active precincts Stormwater management across the site has been designed to direct discharge from WSUD around created and retained WSF breeding ponds for all rainfall events up to and including the 5-year ARI event. This requirement is included in the Aura Development Stormwater Management Plan and shown on design drawings.
PCEMP - WSF 5	Maintaining natural groundwater hydroperiod and other water chemistry aspects (particularly pH and tannin levels) of retained habitat areas.	Compliant	All active precincts Monitoring of hydroperiod and water chemistry of a representative sample of retained habitat areas across Aura has been conducted in accordance with the requirements of the WSFMP. Results of monitoring of retained habitat is provided in Table A 5, WSF-26.

PCEMP - WSF 6	Maintaining and enhance vegetation communities within retained habitat areas through weed management.	Compliant	All active precincts Retained habitat areas are maintained in accordance with the Environmental Rehabilitation Plan, which includes weed management requirements.
PCEMP - WSF 7	Deter inappropriate recreational activities in retained frog habitat through signage, vegetation planting and physical barriers.	Compliant	All active precincts Security fencing is installed around construction areas to prevent public access. Within active construction areas, protected vegetation and conservation areas are demarcated with flagging tape and "no go" signage to prevent unauthorised access.
PCEMP - WSF 8	Adjacent earthworks (i.e. filling works, clearing of vegetation etc.) to be undertaken to avoid impacts on retained habitat.	Compliant	All active precincts As reported in the Superintendents' Monthly Progress Reports and Construction Contractors' Monthly Environment Reports, all protected vegetation and conservation areas were demarcated with flagging tape and "no go" signage prior to commencement of clearing. There are no known instances of unplanned clearing in conservation areas and retained habitat.
PCEMP - WSF 9	Taking practical measures to reduce lighting in proximity to areas of retained Wallum Sedge Frog habitat where possible.	Compliant	All active precincts During construction, light exposure in close proximity to retained Wallum Sedge Frog habitat is minimal. There is generally no construction works on site after 6 pm and site compounds are not located in close proximity to retained habitat.
PCEMP - WSF 10	Until the off-maintenance period, monitoring will be undertaken in accordance with the WSFMP.	Compliant	All active precincts On Maintenance monitoring of existing and created Wallum Sedge Frog habitat has been undertaken in accordance with

				the requirements of the WSFMP. Refer to Appendix A, Table A 5, Item WSF-26 for monitoring results.
	PCEMP - WSF 11	If clearing occurs outside the delineated, approved areas, cease all work in the area affected and advise the Superintendent (and regulatory agencies if protected communities/species). Instigate rehabilitation efforts immediately at any area accidentally cleared in accordance with directions from the Superintendent. Specific corrective actions associated with the retained Wallum Sedge Frog breeding habitat are to be implemented in accordance the requirements of the WSFMP.	Compliant	All active precincts As reported in the Superintendents' Monthly Progress Reports and Construction Contractors' Monthly Environment Reports, the clearing area was surveyed, and all protected vegetation and conservation areas were demarcated with flagging tape and "no go" signage prior to commencement of clearing. There are no known instances of unplanned clearing in conservation areas.
	PCEMP - WSF 12	Annual reporting will be undertaken of all monitoring activities for Wallum Sedge Frog.	Compliant	All active precincts Annual reporting has been undertaken as set out in the WSFMP. Refer to Appendix A, Table A 5, Item WSF-26 for a summary of monitoring undertaken and key findings.
Vegetation Management	PCEMP - VM 1	The area of EPZ to be conserved and rehabilitated must not be adversely affected by the works as identified on construction plans, marked and protected through the use of barrier fencing protection.	Compliant	All active precincts As reported in the Superintendent's Monthly Progress Reports and Construction Contractors' Monthly Environment Reports, all protected vegetation and conservation areas (including the Environmental Protection Zone) are demarcated with flagging tape and "no go" signage. There are no known instances of clearing outside the delineated approved areas.
	PCEMP - VM 2	Activities such as storage of materials, parking, liquid disposal, refuelling activities, construction site office or shed, combustion, stockpiling of soil, any filling or excavation activity (unless approved	Compliant	All active precincts As reported in the Superintendent's Monthly Progress Reports and Construction Contractors' Monthly Environment Reports, all

	by the Construction Superintendent or Proponent) and use of unauthorised chemicals will be prohibited within the EPZ.		protected vegetation and conservation areas (including the Environmental Protection Zone) are demarcated with flagging tape and "no go" signage. No prohibited activities have occurred within the Environmental Protection Zone.
PCEMP - VM 3	Retained trees shall not have their crown removed. The contractor is to take all reasonable care to ensure that no branches and trunks are damaged during the construction.	Compliant	All active precincts This requirement is noted in the Construction Contractor's CEMPs. There have been no instances recorded of vegetation removal contrary to these requirements.
PCEMP - VM 4	All staff involved in construction are made aware of the defined significant and protected vegetation areas including all personnel engaged in preconstruction works.	Compliant	All active precincts All persons working on site are required to attend the Construction Contractor's Project Induction, which includes information on the location and importance of conservation areas on site. The Construction Contractors' Monthly Environment Reports note that regular toolbox meetings are also held on environment matters, including the extent and significance of protected vegetation areas on site.
PCEMP - VM 5	All tree roots that are damaged during excavations and related activities are to be saw cut to a clean surface and are to be treated with a fungicidal solution prior to backfilling or within 24 hours of the damage to the root occurring.	Compliant	All active precincts The Construction Contractors' CEMPs adopt this requirement and there are no instances reported that are contrary to these requirements.
PCEMP - VM 6	All construction traffic will be confined to designated access roadways to prevent soil compaction. No heavy machinery is to be driven under canopies of significant vegetation nominated for retention.	Compliant	All active precincts The Construction Contractors' CEMPs adopt the specified haul road locations, and this has been implemented on site.
PCEMP - VM 7	Livestock and the general public will be excluded from HMUs undergoing ecological enhancement,	Compliant	All active precincts

	unless temporary crash grazing is being used to control exotic pasture grasses.		Fencing has been installed to exclude public access and cattle from HMUs undergoing ecological enhancement.
PCEMP - VM 8	Rehabilitation within HMU's in the EPZ in Precinct will be implemented in accordance with an Environmental Rehabilitation Plan.	Compliant	All active precincts Rehabilitation works in the EPZ are being progressively undertaken as part of implementation of the Environmental Rehabilitation Plans.
PCEMP - VM 9	Visual and photographic monitoring will be conducted to evaluate the effectiveness of the enhancement strategies within HMU's in the EPZ. Photo point records will be maintained every 6 months. Monitoring and reporting to be completed until handover requirements are satisfied.	Compliant	All active precincts Bi-annual monitoring and annual reporting has been completed in accordance with the Environmental Rehabilitation Plan.
PCEMP – VM 10	A permanent flora transect will be established to represent treatment types and target communities, undertaken annually and identified in precinct Environmental Rehabilitation Plans	Compliant	All active precincts Bi-annual monitoring and annual reporting has been completed in accordance with the Environmental Rehabilitation Plan.
PCEMP - VM 11	Implement corrective actions if vegetation clearing occurs outside the delineated, approved areas: Cease all work in the area affected and advise Superintendent (and regulatory agencies if protected vegetation). Instigate rehabilitation efforts immediately at any area accidentally cleared in accordance with directions from the Superintendent. In relation to the success of rehabilitation works, an adaptive management approach will be taken	Not applicable	All active precincts There are no known instances of clearing outside the delineated approved areas, therefore corrective actions have not been triggered.

		and outlined in the Precincts associated with this CEMPs Environmental Rehabilitation Plan. Whilst not expected on the basis of previous surveys (as discussed in Table 3-1), if any Listed Threatened MNES vegetation species are identified during construction, the contractor will adopt the following corrective actions: Confirm the identity of the species found with the assistance of a qualified ecologist; and If confirmed as a Listed Threatened Species, undertake transplanting of the plant(s) into an appropriate location in the Environmental Protection Zone where it will be protected.		
	PCEMP - VM 12	Any vegetation compliance issues must be incorporated into the regular environmental reporting required by the contractor to the Superintendent. A report will be produced annually for the duration of the ecological enhancement program (which may extend beyond the construction program for the rest of the development in Precincts associated with this CEMP.	Compliant	All active precincts This requirement is noted in the Construction Contractors' CEMPs. There have been no instances recorded of vegetation removal contrary to these requirements. Monitoring and reporting requirements for the ecological enhancement program are outlined in the WSFMP and Precinct Environmental Rehabilitation Plans. Reporting requirements under these plans have been implemented.
Pest Management	PCEMP - P 1	The construction crew and visitors to site will not be permitted to bring domestic animals to the construction works site or in conservation areas of the project site.	Compliant	All active precincts This commitment has been included in the Construction Contractor's CEMP. The Construction Contractors' Monthly Environment Reports confirm that there have been no incidents of domestic animals brought to site.

PCEMP - P 2	Putrescible waste are managed and transported off the site for disposal.	Compliant	All active precincts This commitment has been included in the Construction Contractor's CEMP. Putrescible wastes are contained and disposed of in a lawful manner. The Construction Contractor maintains appropriate waste records.
PCEMP - P 3	Regular checking of the performance criteria will be undertaken by the contractor and the Superintendent.	Compliant	All active precincts The Construction Contractor assesses achievement of the Pest Management Performance Criteria on a monthly basis and reports this to the Superintendent in the Monthly Environment Report.
PCEMP - P 4	Regular checking is required to identify if fish predators (in particular mosquito fish <i>Gambusia holbrooki</i>) are located within retained Wallum Sedge Frog breeding habitat.	Compliant	All active precincts Monitoring of fish predators is conducted as part of presence/absence surveys for Wallum Sedge Frog, as set out in the WSFMP.
PCEMP - P 5	The conservation areas and the retained WSF habitats will be inspected weekly by the contractor to identify any ground disturbance possibly caused by feral animals, including: dingo, wild dog, wild cat, fox, pig, black rat, brown hare, spotted turtle-dove, cane toad and eastern gambusia. If this is observed, this is to be reported directly to the Approval Holder's Environmental Management Representative to enable investigations to be conducted in consultation with the Sunshine Coast Regional Council.	Compliant	All active precincts Daily observations of pest flora and fauna are recorded within the Construction Contractors Daily Environmental Inspection Checklist.
PCEMP -	Maintain a record of any siting (including animal tracks) of any predatory exotic fauna (cats, foxes,	Compliant	All active precincts

	P 6	dogs, pigs) including the date, time and location of the siting. Records are to be maintained in the weekly inspection checklist and made available to Stockland and SCRC on request.		Daily observations of pest flora and fauna are recorded within the Construction Contractors Daily Environmental Inspection Checklist.
	PCEMP - P 7	Corrective action in accordance with Section 5.6.5 (of the PCEMP) is to be undertaken where non-compliance of the performance criteria is observed.	Compliant	All active precincts As reported in the Construction Contractors' Monthly Environment Reports, weed management performance criteria have been achieved throughout the reporting period.
	PCEMP - P8	Any pest control measures implemented must be incorporated into the regular weekly/monthly environmental report required by the contractor to the Superintendent.	Compliant	All active precincts The Construction Contractor records details of pest control measures undertaken as part of the Monthly Environment Report.
Weed Management	PCEMP - W 1	Implement the following weed management measures: Treatment of existing weeds within the construction site. Limiting machinery access near retained vegetation, Wallum Sedge Frog retained habitat and the EPZ. Wash-down facilities are provided on site. Certification of the origin of construction material is required to manage the importation of weed species onto site. Mechanical removal (by hand or machine) will be required for the removal of larger plants such as pine and lantana. In the area of Wallum Sedge Frog habitat within the EPZ, chemical spot	Compliant	All active precincts The following weed management measures have been implemented: The Construction Contractor undertakes regular inspections and removal of weeds from within the construction site. Machinery is not permitted to enter conservation areas, unless instructed by the Superintendent and in accordance with the EPBC Conditions of Approval. All fill material has been sourced from within the site.

	spraying will be unsuitable, and mechanical or hand removal of pasture grasses will be required.		
PCEMP - W 2	Edge planting is to be undertaken to prevent weed species from penetrating high conservation areas which in the associated precincts is the EPZ and retained Wallum Sedge Frog habitat contained within. These areas of edge planting are to be at least 5 metres in width.	Compliant	All active precincts Landscaping design include dense edge planting with native and endemic species to minimise invasion of weed species.
PCEMP - W 3	Green waste handling, stockpiling and disposal procedures will be developed and implemented on the site.	Compliant	All active precincts No Green Waste has been generated. All topsoil and mulched material has been re-used onsite.
PCEMP - W 4	Plant material will be removed from site in a manner which reduces disturbance and is to be disposed of at an approved green waste disposal facility or mulched on-site for landscaping purposes.	Compliant	All active precincts No Green Waste has been generated. All topsoil and mulched material has been re-used onsite.
PCEMP - W 5	Machinery used for earth-moving and vegetation- clearing will be cleaned and inspected prior to the commencement of work to identify any attached material that needs to be removed to avoid the spread of weeds.	Compliant	All active precincts The Construction Contractor requires a Vehicle Inspection Checklist Form to be provided for all machinery that enters the site.
PCEMP - W 6	Control <i>Baccharis halimifolia</i> and <i>Pinus elliottii</i> in conservation areas.	Compliant	All active precincts Weed management within conservation areas is undertaken in accordance with the Vegetation Management and Rehabilitation Plan and Environmental Rehabilitation Plans.

PCEMP - W 7	During rehabilitation within each HMU in the EPZ, measures will be required in place to prevent the spread of weed seeds and diseases such as Phytophthora, Myrtle Rust and Chytrid fungus.	Compliant	Precinct specific rehabilitation works are detailed in the Environmental Rehabilitation Plans, which are reflected in landscape drawings and specifications.
PCEMP - W 8	Any requirements for fire management within HMU's listed in section 5.5 will be outlined in detail in the Environmental Rehabilitation Plan for this area.	Compliant	Precinct specific rehabilitation works are detailed in the Environmental Rehabilitation Plans, which are reflected in landscape drawings and specifications.
PCEMP - W 9	The contractor will conduct weekly visual inspections to identify infestations of restricted invasive plants within the construction area and vehicle site access points. Monitoring of weed infestations within conservation areas will be undertaken in accordance with the Environmental Rehabilitation Plan.	Complaint	All active precincts Regular weed monitoring and removal is undertaken throughout the construction area and is reported in the Construction Contractors' Monthly Environmental Reports.
PCEMP - W 10	Corrective action is to be undertaken where non-compliance of the performance criteria is observed.	Compliant	All active precincts As reported in the Construction Contractors' Monthly Environment Reports, weed management performance criteria have been achieved throughout the reporting period.
PCEMP - W 11	If clearing occurs outside the delineated, approved areas, cease all work in the area affected and advise Superintendent and relevant regulatory agencies. Instigate rehabilitation efforts immediately at any area accidentally cleared in accordance with directions from the Superintendent.	Compliant	All active precincts As reported in the Construction Contractors' Monthly Environment Report, weed management performance criteria have been achieved throughout the reporting period.

	PCEMP - W 12	For retained or rehabilitated habitat, undertake corrective actions as outlined in the Vegetation Management Plan or the detailed Environmental Rehabilitation Plan relevant to that area.	Compliant	All active precincts As reported in the Construction Contractors' Monthly Environment Report, weed management performance criteria have been achieved throughout the reporting period.
	PCEMP - W 13	Any weed control measures implemented and non-compliance must be incorporated into the regular environmental reporting required by the contractor to the Superintendent.	Compliant	All active precincts Weed management measures and compliance with the performance criteria are reported in the Construction Contractors' Monthly Environment Report.
Auditing, Reporting and Revisions	PCEMP - A 1	Biannual systems audit of PCEMP to review environmental issues onsite and the effectiveness of these systems in managing these. The audit will consist of a document review or desktop audit conducted in conjunction with a technical or operational audit.	Compliant	All active precincts The Superintendent conducts an audit of the PCEMP on a monthly basis. This includes a desktop assessment of records and an on-ground inspection. A monthly audit report is prepared outlining the findings of the assessment.
	PCEMP - A 2	Annual systems audit of PCEMP to assess the current compliance status of the site against the EPBC Act Conditions of Approval and requirements of Approved plans and documents.	Compliant	All active precincts An audit of the PCEMP has been undertaken by SMEC and the findings documented in this table of the ACR.
	PCEMP - A 3	Audits will to be entered into an audit schedule. The minimum content of the schedule is to be; Type of audit i.e.: Sediment Control Audit. Date of audit, start and completion times. The personnel involved in the audit. Audit Scope – predetermined prior to audit date. Audit findings.	Compliant	All active precincts An Audit schedule has been developed and is maintained.

	Audit Recommendations. Corrective and Preventative Action. Audit Review.		
PCEMP - A 4	A weekly assessment of onsite environmental activities and controls in accordance with the PCEMP	Compliant	All active precincts The Construction Contractor conducts a weekly audit of onsite environmental activities. These are included within the Construction Contractors' Monthly Environment Reports.
PCEMP - A 5	A monthly compilation of weekly monitoring activities to be compiled and submitted to the Construction Superintendent.	Compliant	All active precincts The Construction Contractor conducts a weekly audit of onsite environmental activities. These are included within the Construction Contractors' Monthly Environment Reports that are submitted to the Construction Superintendent.
PCEMP - A6	This PCEMP will be reviewed on an annual basis, or as the need for review is identified. The review will be scheduled by the Approval Holder's Environmental Management Representative, and be inclusive of the Principal Contractor, Construction Superintendent and other interested parties and stakeholders. All personnel involved with the Environmental Management of the Project are required to attend the review. The Proponent will assess the results of this review and make amendments to this PCEMP as required.	Compliant	All active precincts The PCEMP was updated in 2021. Stockland submitted the most recent independent audit to DotEE on 20 October 2021. No non-compliance items were found during the audit process. There were no updates required to the PCEMP from the audit.

Water Quality Management Plan

The Water Quality Management Plan (WQMP) outlines the management and monitoring requirements for surface water and groundwater on and adjacent to the Aura site. The WQMP identifies measurable performance indicators and goals. It sets monitoring and reporting periods and methods for sampling and data collection. It includes methods for detecting relevant changes in surface water and groundwater and identifies corrective actions to be implemented. This ACR reports on compliance with Revision 5 of the WQMP dated September 2020.

Table A 4: Compliance Assessment of the Water Quality Management Plan (Revision 5, September 2020)

WQMP Section	ld.	Condition	Is the Project Compliant with this Condition	Evidence/Comments
Section 2.1.2	WQMP-1	Monthly monitoring of ambient water quality is to occur at nine locations within the site, four each respectively on Bells Creek North, three on Bells Creek South and two on Lamerough Creek. Commence monitoring in the respective waterways a minimum of six months ahead of any development works occurring within local catchments and must encompass wet and dry conditions. Monitoring will continue for a minimum of 12 months after all development work has been completed within the respective catchments, or sooner if deemed appropriate by the relevant nominated assessing authority. Analyse samples for water the parameters listed in Section 2.1.2.	Compliant	Monthly ambient surface water monitoring commenced at two locations on Lamerough Creek and at four locations in Bells Creek North in February 2014. Construction in the Lamerough Creek catchment commenced in January 2015 and construction in the Bells Creek North catchment commenced in March 2016. Monitoring commenced at three locations at Bells Creek South in July 2017. Construction commenced in the Bells Creek South catchment in May 2018. The duration of pre-construction monitoring undertaken exceeds the required minimum six-month requirement. All parameters outlined in Section 2.1.2 were sampled monthly.
Section 2.1.3	WQMP-2	Event based water quality samplers to be installed on Bells Creek North and South at the upper and lower boundaries of the Caloundra South site a minimum of six months prior to any development works occurring within the catchments. This six- months period will encompass a suitable range of wet and dry weather	Compliant	Event based water quality samplers were installed at locations on Bells Creek North in March 2014 and in Bells Creek South in June 2017 at the upper and lower boundaries of the Aura site. Monitoring in the respective waterways was commenced six months ahead of any development works occurring within local catchments (encompassing wet and dry conditions).

		conditions, with special emphasis on wet conditions when any potential impacts from the site will be most noticeable. All of the above samples will be analysed for the following parameters: Flow Total Suspended Solids; Total Nitrogen; and Total Phosphorus.		These event based monitoring stations were decommissioned upon endorsement of the latest version of the WQMP (September 2020). However, flow monitoring still continues at the real-time turbidity monitoring sites. During the 2021/2022 compliance reporting period, six events have been recorded. Event based monitoring samples were analysed for the parameters listed in Section 2.1.3.
Section 2.1.3	WQMP-3	At each of the monitoring sites listed above (WQMP-2), additional event based water quality samplers are to be deployed midway along Bells Creek North and South before substantial urban land development works are to commence in the areas upstream of these locations. These samplers will be triggered by flows in either of the creeks, and will collect composited, flow proportional samples from significant runoff events. Analyse samples for the following parameters: Flow Total Suspended Solids Total Phosphorus	Compliant	An additional monitoring station was deployed midway along Bells Creek North in July 2016 six (6) months before substantial urban land development works commenced in the areas upstream of this location. All samples have been analysed for the parameters listed in Section 2.1.3 of the WQMP.
Section 2.1.4	WQMP-4	Establishment and continuation of Ecosystem Health Monitoring Program (EHMP) for two sites within Bells Creek downstream of the development	Compliant	Since October 2013, Healthy Land and Water have monitored ambient water quality at two locations within Bells Creek downstream of the development. This monitoring is undertaken as part of the Ecosystem Health Monitoring Program (EHMP),

				which is a multi-agency funded (led by the Queensland Government) regional environmental monitoring program. Data collected from monitoring is provided to Stockland for assessment purposes and is reported by Healthy Land and Water through the Healthy Waterways Report Card.
Section 2.1.5	WQMP-5	 Establish real time turbidity monitoring stations to be established at the following locations a minimum of 6 months before development starts in a catchment: Bells Creek North and South at the lower boundary of the site Bells Creek North and South at the upper boundary of the site; and The downstream extent of the development footprint within the Lamerough Creek Catchment. 	Compliant	Three real time turbidity monitoring stations were installed in February 2014, two on Bells Creek North (upstream and downstream), two on Bells Creek South (upstream and downstream) and one on Lamerough Creek (downstream). Construction in the Lamerough Creek catchment commenced in January 2015 and construction in Bells Creek North commenced in March 2016. Turbidity monitoring in the respective waterways commenced a minimum of six months ahead of development works occurring within each catchment and will continue for a minimum of twelve months after the completion of development works within the respective catchments. This is outlined in Section 2.1.5 of the WQMP.
Section 2.1.6	WQMP-6	Two load-based monitoring sites will be established within the ultimate development footprint. Data will be collected for a two-year period to quantify the quality of run-off from the site, commencing within one year of construction starting elsewhere on the site.	Compliant	Two load-based monitoring sites were established in the Bells Creek Catchment in January 2016 and were decommissioned in June 2018.
Section 2.1.6	WQMP-7	At each of the two load-based monitoring sites listed above (WQMP-6), an event-based stormwater sampler is to be installed and stormwater flow and quality data collected from at least 20 representative storms over a two-year period. Samples collected will be composited and event mean concentrations for each storm event derived.	Compliant	Two load-based monitoring sites were established in the Bells Creek Catchment in January 2016 and were decommissioned in June 2018. During this period, samples were collected from twenty storm events and were analysed for the parameters listed in Section 2.1.6 of the WQMP.

Section 2.1.7	WQMP-8	 Construction stage water quality - the following surface water monitoring regime is to be integrated into each Precinct CEMPs: Regular (daily and after major rain events of greater than 25 mm in 24 hour) site inspections of all erosion and sediment control measures. Regular (daily and after major rain events of greater than 25 mm in 24 hour) inspections of areas surrounding construction site to detect and manage any occurrence of sediment deposition off-site. Rainfall will be recorded at 9 am each working day from an installed rain gauge. All construction activities will be monitored daily for compliance with erosion and sediment control measures. Within sediment basins, turbidity, pH and dissolved oxygen will be measured prior to discharge. 	Compliant	Surface water monitoring requirements have been incorporated into Section 5.1.4 of the PCEMP.
Section 2.2.3	WQMP-9	Groundwater Pre-construction Baseline Monitoring: Pre-construction baseline groundwater monitoring will be carried out for at least ten (10) rounds over at least a 12-month period at all bores within the catchment where practicable for both groundwater level and chemistry. Analyse samples for the parameters listed in Section 2.2.3.	Compliant	Baseline groundwater monitoring has been completed in accordance with the requirements of the approved revision of the Water Quality Management Plan in effect at the time of sampling. All sampled were tested for the field and analytical parameters listed in Section 5.2.2 of the WQMP. Surveillance baseline monitoring of bores in the Lamerough Creek catchment was conducted in September 2014 and active construction commenced in January 2015. Surveillance baseline monitoring of bores in the Bells Creek north catchment commenced in October 2015 and continued until active construction commenced in March 2016. Surveillance baseline monitoring of bores in the Bells Creek south

				catchment commenced in March 2016 and was completed in April 2017. Construction commenced in the Bells Creek South catchment in May 2018.
Section 2.2.4	WQMP-10	Groundwater Construction Phase Monthly Monitoring: Those bores within catchments where there are construction activities occurring and which are in close proximity (i.e. within 500m) to areas of active construction works will be sampled on a monthly basis. Analyse samples for the parameters listed in Section 2.2.4.	Compliant	Monthly monitoring was undertaken for all Control bores and Sentinel Bores and Construction bores within 500 m of construction works. All samples have been analysed for the parameters listed in Section 2.2.4 of the Water Quality Management Plan.
Section 2.2.5	WQMP-11	Groundwater Construction Phase Biannual Monitoring: All bores within the site will be sampled on a biannual basis, up to and for 12 months after active development works are completed in respective catchments. Analyse samples for the parameters listed in Section 2.2.5.	Compliant	Biannual groundwater monitoring of all bores within the site (WQMP, Figure 2-2) was undertaken in March and October 2021 (this excluded where bores were dry). All samples were analysed for the parameters listed in Section 2.2.5 of the Water Quality Management Plan.
Section 3.1.2	WQMP-12	 Construction stage water quality: All discharge from site sedimentation basins as per performance criteria included in precinct CEMPs. During periods of flow in Bells Creek North or South and for any such flow events up to and including the *design rainfall event (as specified below), discharge turbidity offsite (as measured by the downstream automated turbidity monitor) to be no greater than 10% above background with background being the quality of water entering the 	Compliant	Prior to the dewatering of sediment basins, captured runoff was treated to meet the nominated water quality performance criteria for all rain events up to and including the design rainfall event. Water quality monitoring results are provided in the Construction Contractors' Monthly Environment Reports. Turbidity at the downstream Bells Creek North and Bells Creek South sites remained within permitted limits of no more than 10% above the upstream site at most times during the reporting period. Investigations/surveillance assessments were triggered for exceedances at the downstream site and results showed there were no construction related impacts up to and including the design rainfall event.

		site via the culverts where Bells Creek North and South pass under the Bruce Highway. *Design rainfall event is defined as — For traditional sediment basins, the design rainfall event is 77 mm over a 5 day period. For high efficiency sediment basins, rainfall intensity and inflow duration govern the time available for suspended sediment to settle in the basin. The design rainfall event for these basins is 0.5 time the peak 1 year ARI discharge.		Result of turbidity monitoring in Bells Creek North and Bells Creek South are compiled within the Annual Water Quality Monitoring Report.
Section 3.1.3	WQMP-13	Operational stage water quality – Assess receiving water quality in Pumicestone Passage and Bells Creek using the methods described in Section 4.1.2	Compliant	Downstream Pumicestone Passage and Bells Creek ambient operational water quality monitoring was completed in accordance with Section 2 of the WQMP. Water quality results in Pumicestone Passage at the mouth of Bells Creek showed no detectable construction or operational impacts on water quality. Water quality in Bells Creek estuary was mostly maintained within natural variability with the exception of turbidity in December, which exceeded the corrective action level (Bells Creek) likely due to the significant rainfall (124 mm in 3 days). Result of turbidity monitoring in Bells Creek North and Bells Creek South are compiled within the Annual Water Quality Monitoring Report.
Section 3.2	WQMP - 14	Groundwater – Assess groundwater quality and levels using the methods described in Section 4.1.3	Compliant	Groundwater monitoring was completed in accordance with Section 2 of the WQMP. The results showed that there were no detectable impacts on groundwater from active construction areas. Monitoring results are compiled within the Annual Water Quality Monitoring Report.

APPENDICES

Section 5.1	WQMP-15	Where trigger values/performance criteria in Section 3 are exceeded, implement further investigations as per Table 5-1.	Compliant	Where required, further investigation of water quality monitoring results has been undertaken to identify the source of outliers in data. Outcomes of further investigations found no evidence of construction or operational impacts, up to and including the design rainfall events.
Section 5.2	WQMP-16	If further investigations as outlined in Section 5.1 indicate that construction activities or operation of the site have contributed to water quality impacts, corrective actions will be implemented as per Table 5-2	Not Applicable	During the reporting period, there have been no exceedances of water quality performance criteria as a result of construction activities, up to and including the design rainfall events.

Wallum Sedge Frog Management Plan

The WSFMP provides the overarching strategy to mitigate impacts of the development on the Wallum Sedge Frog and protect and create Wallum Sedge Frog habitat and movement opportunities throughout Aura. The overarching strategy of the WSFMP is built upon through development of a detailed mitigation strategy that documents how Wallum Sedge Frog habitat will be conserved and re-created. This ACR will report on progress made in implementing the commitments made in the WSFMP, including an update on the results of monitoring of existing and re-created habitat across the site. The ACR will report on Revision G of the plan, dated May 2020.

Table A 5: Compliance Assessment of the Wallum Sedge Frog Management Plan (Revision G, May 2020)

Section	ld.	Condition	Is the Project Compliant with this Condition	Evidence/Comments
Section 3.2	WSF-1	Establish frog habitat conservation areas and land use zones. Activities (i.e. pedestrian paths, boardwalk etc.) must be compatible with conservation and other zones as outlined in Table 2.4 of the WSFMP.	Compliant	Frog habitat conservation areas are shown on the Caloundra South Master Plan, as approved by Economic Development Queensland, the State Government agency charged with planning responsibility for the site. They are also shown on Map 2.2d (Appendix B). Prior to any works within the Frog Zone or Frog Buffer, a senior ecologist reviews the design drawings and conducts a site inspection to confirm that the design meets the requirements of the WSFMP and impacts to Wallum Sedge Frog are avoided or minimised.
Section 3.5	WSF-2	Implement the following location specific management and mitigation commitments for Wallum Sedge Frog into the development, as detailed in Table 3.5b of the WSFMP. Northern development zone commitments include: Partial retention and protection of habitat patch 45 Inclusion of frog friendly underpasses / crossings across existing sedge habitats associated with habitat patch 44.	Compliant	Northern Development Zone As shown on Map 2.2d (Appendix B), the design will partially retain habitat patches 45 and 44. The Aura Boulevard bridge over Lamerough Creek includes a dedicated frog crossing on the southern approach as well as a movement corridor underneath the bridge. The dedicated frog crossing has been designed in accordance with the specifications outlined in Table 3.5a of the WSFMP. The crossing consists of a 3000 X 1500 mm reinforced concrete box culvert, which exceeds the minimum height requirements (i.e. 900mm) outlined in the WSFMP, and Queensland Government fauna sensitive road guidelines (TMR, 2010).

Wallum Sedge Frog fauna friendly crossings and frog movement barriers at Bellvista Boulevard.

Central development zone commitments include:

Partial retention of habitat patches 36 and 39 where not impacted by the developable footprint, and complete retention of patch 71.

Retention of possible drought refugia in habitat patch 36.

Frog friendly creek structures and frog movement barriers, and an additional frog dedicated underpass at each of the three road crossing the realigned Bells Creek north movement corridor.

Southern development zone commitments include:

Retention of habitat patches 75, 76 and 78 in their entirety.

Partial retention of habitat patches 79, 72, 3 and 1.

Retention of likely drought refugia within habitat patches 91, 76, 75, 72 and 3.

Frog friendly creek crossing structures and movement barriers, and an additional frog dedicated underpass at the four road crossings over the Bells Creek South corridor. The culvert design includes a natural floor and grasses and sedge planted at the mouth of the culvert. The area of the frog movement corridor underneath the bridge has been maximised by setting the bridge abutments high on the bank and is protected from all rainfall events up to and including the five-year ARI event. The movement corridor has been revegetated using sedges and grasses and two Wallum Sedge Frog breeding ponds have been constructed at both sides of the culvert to encourage movement.

Construction of the Aura Boulevard Bridge over Lamerough Creek commenced in November 2015, with practical completion reached in November 2016.

Central Development Zone

As shown on Map 2.2d (Appendix B), the design will retain habitat patches 36 and 39 where not impacted by the developable footprint and will completely retain patch 71.

Construction of the Aura Boulevard bridge over Bells Creek North commenced in January 2018, with practical completion reached in August 2019. The design includes a dedicated frog crossing on the southern approach as well as a movement corridor underneath the bridge. The dedicated frog crossing has been designed in accordance with the specifications outlined in Table 3.5a of the WSFMP. The crossing consists of a 1200 X 2400 mm reinforced concrete box culvert, which exceeds the minimum height requirements (i.e. 900 mm) outlined in the WSFMP, and Queensland Government fauna sensitive road guidelines (TMR, 2010). The culvert design includes a natural floor and grasses and sedges planted at the mouth of the culvert.

The area of the frog movement corridor underneath the bridge has been maximised by setting the bridge abutments high on the bank. The area will be revegetated using sedges and grasses.

				As shown on Map 2.2d (Appendix B), the design will retain habitat patches 75, 76 and 78 and partially retain habitat patches 79, 72, 3 and 1. Based on the survey results from the most recent Phase 1 preconstruction surveys completed in 8-14 February 2021, the extent of habitat polygon 79, 75 and 72 has been significantly reduced and habitat polygon 91 was not mapped as habitat during the survey. These results reflect the increased understanding of Wallum Sedge Frog habitat across the predeveloped sections of the site. No development has occurred within or adjacent to these habitat polygons. Construction of the Bells Creek Arterial bridges over Bells Creek south and north commenced in April 2021 and is expected to be complete in late 2022. Consideration was given to the inclusion of frog culverts at Bells Creek north and south however the expansive bridge openings were considered sufficient to enable frog movement. Frog fencing will be included at key locations along the alignment to facilitate safe passage under the bridge.
Section 3.6	WSF-3	During construction exclusion fencing will be established around the frog buffer and habitat areas.	Compliant	The PCEMP includes the requirement for exclusion fencing to be installed around the frog buffer and frog zone. Flagging tape, physical barriers and "No Go" signage was installed around the frog zone and frog buffer prior to commencement of works in each Precinct. The daily construction checklist includes a requirement to check that all works are occurring within the designated works area.
Section 3.6	WSF-4	Temporary stormwater treatment devices will be designed so as to avoid directing run off into or across areas of identified (breeding) habitat.	Compliant	Construction related stormwater has been managed in accordance with the approved ESC plans, which requires that discharge from sediment basins is directed away from created and retained wallum sedge frog ponds for all rainfall events up

				to and including the design rainfall event. Prior to commencement of works, a senior ecologist reviews the ESC plans and conducts a site inspection to check the suitability of proposed discharge locations.
Section 3.6	WSF-5	Construction of some ponds particularly along Bells Creek North should proceed ahead of the development front to maintain continuity of habitat connectivity.	Compliant	Wallum Sedge Frog breeding ponds have been created in advance of construction of the development. In Precinct 2, Wallum Sedge Frog breeding ponds were created in June 2015 in the Frog Zone, providing Wallum Sedge Frog movement along Lamerough Creek. In Precincts 4 and 5, nine Wallum Sedge Frog breeding ponds were created along the northern bank of Bells Creek North in November 2016. In Precinct 7-12, Wallum Sedge Frog ponds were completed in January 2018 and April 2019 in the Frog Zone on the southern bank of Bells Creek North. Wallum Sedge Frog ponds were completed along the northern bank of Bells Creek South in October 2020 and along the southern bank of Bells Creek South in January 2021. These works now complete the construction of ponds along this corridor and within the development.
Section 3.6	WSF-6	During construction, only appropriately trained personnel should undertake the removal of native fauna. A licensed spotter and catcher must be on-call for the duration of bulk earthworks and clearing activities and will conduct a visual inspection of the site for animals immediately prior to and during vegetation clearance works.	Compliant	This commitment has been included in the PCEMP and was implemented. The appropriately licensed fauna spotter-catcher/s supervised all clearing activities and was available on-call for the duration of bulk earthworks. During clearing activities, the licensed fauna spotter-catcher/s: Identified the presence of any fauna or associated habitat / breeding places Managed the relocation of any displaced fauna to appropriate retained habitat or appropriately licensed wildlife facilities as necessary

				 Managed the relocation of habitat features when appropriate Documented all incidences of disturbance / destruction of animal breeding places and interference with wildlife.
Section 3.6	WSF-7	During construction, in stream works should be completed as quickly as possible to minimise disturbance to aquatic species	Compliant	This commitment has been included in PCEMP. Construction activities have been programmed to minimise the duration of in-stream works. To minimise the duration of works in Lamerough Creek and Bells Creek North, pre-fabricated deck units were used during construction.
Section 3.6	WSF-8	During construction, fauna fencing and wildlife structures installed during construction and maintained during the operational stage should be designed to minimise harbourage and roosting opportunities for pest species.	Compliant	All fauna fencing and structures have been designed to minimise harbourage and roosting opportunities for pest species.
Section 3.6	WSF-9	Induction training for wildlife management for contractor staff and other personnel that enter the construction site.	Compliant	All contractor staff and other personnel that enter the construction site attend induction training which includes fauna awareness and management.
Section 3.6	WSF-10	A licensed spotter and catcher will be on-call for the duration of bulk earthworks and clearing activities and a visual inspection of the site for animals will occur immediately prior to and during vegetation clearance works.	Compliant	A pre and post clearance survey report is included within relevant Construction Contractors' Monthly Reports.
Section 3.6	WSF-11	Construction crew will not be permitted to bring domestic animals to the project area.	Compliant	This requirement has been included in the Construction Contractors' CEMPs. As documented in the Construction Contractors' Monthly Reports, there has been no evidence of domestic animals being brought to site.
Section 3.6	WSF-12	Putrescible waste generated during construction will be stored in containers on site to restrict access by	Compliant	This commitment has been included in the Construction Contractors' CEMPs. Putrescible wastes are contained and

		scavenger animals and will be transported off site for disposal.		regularly removed and disposed of at a registered waste facility.
Section 3.6	WSF-13	Fill material used in close proximity to retained habitats should have low clay content and be free of monomeric aluminium	Compliant	On ground investigations were undertaken in regard to soil conditions within the Frog Zone for the creation of Wallum Sedge Frog breeding ponds. Detailed Technical Specifications have been developed to guide construction of frog ponds in the Frog Zone and Frog Buffer.
Section 3.6	WSF-14	Construction and maintenance of temporary drains and or bunding diverting sediment-laden runoff away from areas of frog (breeding) habitat and construction and maintenance of silt traps/fencing upslope of creek lines and areas of frog habitat.	Compliant	Construction related stormwater has been managed in accordance with the approved ESC plans, which requires that discharge from sediment basins is directed away from created and retained wallum sedge frog ponds for all rainfall events up to and including the design rainfall event. Prior to commencement of works, a senior ecologist reviews the ESC plans and conducts a site inspection to check the suitability of proposed discharge locations.
Section 3.6	WSF-15	The temporary use of sterile sorghum to stabilise loose fill in proximity to areas of Wallum Sedge Frog habitat. Sorghum should be used as a temporary stabilising agent. Slower native vegetation should replace or be used in preference to sorghum where ongoing soil disturbance would not occur.	Compliant	Where possible, areas close to Wallum Sedge Frog habitat have been stabilised by re-spreading topsoil that was stripped from the area of disturbance and allowing natural regeneration of the seed bank present. Where this has not been possible, areas have been stabilised using a sterile grass seed appropriate to the growing season.
Section 3.7	WSF-16	Retention, or partial retention, of existing Wallum Sedge Frog habitats within and adjacent to movement corridors along Lamerough Creek, Bells Creek North and Bells Creek South in perpetuity.	Compliant	The Environmental Protection Plan outlines the legal mechanisms which will protect created and retained Wallum Sedge Frog habitat in perpetuity. The latest version of Map 2.2d (April 2022) showing areas of Wallum Sedge Frog habitat retained and created, is provided in Appendix B.
Section 3.7	WSF-17	Creation of artificial Wallum Sedge Frog habitat in areas above Q5 (where possible) in the Frog Zone (and not existing Wallum Sedge Frog habitat) with a	Compliant	Wallum sedge frog ponds have been created in areas above Q5 where possible. Created frog ponds have been designed to be a maximum distance of 300 m from the nearest retained or constructed Wallum Sedge Frog pond, in accordance with the

		maximum distance between breeding opportunities being less than 400 m.		Habitat Connectivity success criteria contained in Table 4.2a of the WSFMP.
Section 3.7	WSF-18	Provision of frog buffers between retained and recreated Wallum Sedge Frog habitat and earthworks and other development-related threats (refer WSFMP, Figure 3.1).	Compliant	During construction 'no go' fencing or flagging and signage has been installed around the frog zone and frog buffer zone.
Section 3.7	WSF-19	Revegetation and rehabilitation of waterway movement corridors using flora species that will extend the extent of existing ecosystems and enhance habitat for Wallum Sedge Frog.	Compliant	Environmental Rehabilitation Plans have been prepared to further detail rehabilitation requirements in each Precinct. Refer to Table A 2 for further details on the status of Environmental Rehabilitation Plans.
Section 3.7	WSF-20	Installation of movement barriers (i.e. frog proof fencing to 'funnel' frog movement under bridge crossings and culvert underpasses.	Compliant	Lamerough Creek At the Aura Boulevard bridge over Lamerough Creek, the high batters of the bridge embankments form an effective barrier to funnel frog movement under the bridge or through the dedicated frog culvert. Bells Creek North Construction of the Aura Boulevard bridge over Bells Creek North commenced in January 2018 and reached Practical Completion in August 2019. The design uses a combination of high batter embankments and frog fencing to funnel frog movement under the crossing. Frog fencing has been installed where the embankment has a slope of less than 1:2. Bells Creek South Construction of the Bells Creek Arterial bridges over Bells Creek south and north commenced in April 2021 and is expected to be complete in late 2022. Consideration was given to the inclusion of frog culverts at Bells Creek north and south however the expansive bridge openings were considered sufficient to enable frog movement.

				Frog fencing will be included at key locations along the alignment to facilitate safe passage under the bridge.
Section 3.7	WSF-21	Ongoing land management to support existing habitats in undeveloped portions of the site	Compliant	Regular weed inspection occurs across the site and weed removal occurs in accordance with the Queensland Government Biosecurity Act 2014. The Queensland Biosecurity Act 2014 commenced in July 2016, replacing the Land Protection (Pest and Stock Route) Act 2002, with generally consistent weed management obligations for landowners. Chopper rolling activities occur where required to maintain pine tree regrowth and support existing habitats in undeveloped portions of the site.
Section 3.7	WSF-22	Periodic slashing and/or pruning of vegetation adjacent to frog barriers.	Compliant	Regular weed inspection occurs across the site and weed removal occurs in accordance with the Queensland Government Biosecurity Act 2014. The Queensland Biosecurity Act 2014 commenced in July 2016, replacing the Land Protection (Pest and Stock Route) Act 2002, with generally consistent weed management obligations for landowners. Chopper rolling activities occur where required to maintain pine tree regrowth and support existing habitats in undeveloped portions of the site.
Section 3.7	WSF-23	Construction and maintenance of silt fencing, bunding and detention basins for containing and treating silt laden runoff, away from areas of sensitive frog habitat.	Compliant	ESC plans have been prepared to direct discharge from sediment basins away from wallum frog breeding habitat for all rainfall events up to and including the design rainfall event. Prior to commencement of works, a senior ecologist reviews the ESCP and conducts a site inspection to check the suitability of proposed discharge locations.
Section 3.8	WSF-24	Stockland has committed (EPBC Act condition 8) to funding of \$0.5M over ten years for priority actions	Compliant	During the reporting period, ongoing research was funded via remaining funds provided by Stockland in 2019 (\$83,000 was

		identified in the WSFMP. The priority actions are outlined in section 3.8 and include (i) studies identified in the national recovery plan for WSF and other studies (ii) impact of noise and light on Wallum Sedge Frog behaviour and breeding (iii) monitoring frog populations adjacent to the development.		provided) to the University of Queensland (UQ). The research proposal approach was endorsed by DotEE during the 2015/2016 reporting period. An update on research tasks completed during the reporting period is provided in Section 2.5
Section 3.9	WSF-25	Rehabilitation of Habitat Management Units (HMUs) including creating compensatory Wallum Sedge Frog habitat must commence within 5 years of commencement of civil (subdivision) works within a development stage or precinct that adjoins an HMU as outlined in Figure 3.9b. Rehabilitation of an HMU including creation of compensatory WSF habitat will be undertaken in accordance with relevant performance objectives and success criteria outlined in Section 4 of the WSMP). A minimum handover of 5ha is required for each stage of rehabilitation. It must also be completed five years prior to finalisation of the development (refer also to the EPP). Across the site, all rehabilitation must be completed five years prior to the finalisation of the development (this commitment is in accordance with Condition 36 of the Preliminary Approval conditions for the Master Plan).	Compliant	An Environmental Protection Plan (RPS, 2015) has been prepared to satisfy the requirements of EPBC Condition 2 and outlines how conservation areas will be rehabilitated and protected in perpetuity. The Environmental Protection Plan commits to commencing rehabilitation within twelve months of registration of the first Plan of Subdivision for the first Precinct in a Habitat Management Unit Precinct Stage. It also states that the Habitat Management Unit will reach On Maintenance within two years after the final Plan of Subdivision for the last Precinct identified in the Habitat Management Unit Precinct Stage. The commitments made in the Environmental Protection Plan have expedited the timeframe for commencement of rehabilitation of a Habitat Management Unit from that stated in the WSFMP. Refer to Table A 2 for further details on the status of Environmental Rehabilitation Plans.
Section 4.2	WSF-26	Section 4.2 outlines the success criteria to be applied to all conservation and open space areas containing Wallum Sedge Frog habitat being claimed for compensation. Monitoring tasks will be applied to measure success criteria and reported annually. The Wallum Sedge Frog population and created	Compliant	Monitoring has been conducted in accordance with the requirements of the WSFMP. Pre-clearing Wallum Sedge Frog Surveys As per Box 1 within the WSFMP, Phase 1 preconstruction surveys were undertaken on 23-25 March and 3 April 2017 and most recently on 8-14 February 2021. Data from the 2021

compensatory habitat monitoring program is detailed in Section 5 (and summarised in Section 6) and includes monitoring during Pre-construction (confirm habitat to be removed / retained), On Maintenance (Confirm successful establishment and colonisation) and Off Maintenance (Confirm habitat use and corridor function).

Table 4.2a outlines the success criteria that aim to ensure that created and retained habitat is maintained in such a way as to safeguard Wallum Sedge Frog habitat and connectivity corridors.

survey has been used to update Map 2.2d (Appendix B) as this represents the most recent information available on Wallum Sedge Frog habitat across the site.

The following Phase 2 pre-construction surveys of Wallum Sedge Frog habitat have also been carried out, immediately prior to the removal of habitat:

- Precinct 1, 2 and Part 3/4 was undertaken on 4 January, 6
 February and 2 December 2014
- Precinct 3-5 was undertaken on 23 September 2016
- Precincts 7-12 was surveyed on 23 September 2017
- Precincts 10-11 Part 7-9+11-12, 15 was surveyed on 20
 March 2018
- Bells Creek Alignment (stages 3 and 4) was surveyed on 16 December 2020.

Existing habitat in the Environmental Protection Zone has been surveyed during pre-construction surveys of the adjacent Precinct area.

On Maintenance Monitoring

During the establishment of the Frog Zone and Frog Buffers, monitoring of Wallum Sedge Frog presence and habitat has been undertaken in both retained and created Wallum Sedge Frog habitat as per the requirements of the WSFMP.

Monitoring results are documented annually. The following survey effort has been undertaken during the reporting period:

- Vegetation Monitoring January, November, and December 2021
- Presence/Abundance Wallum Sedge Frog January 2021

				 Pond Water Quality and Hydroperiod – January, March, November, and December 2021 Wet Weather Runoff Assessments – June and December 2021. Off Maintenance On 29 July 2021 Precinct 2 Area A-B reached off maintenance under the WSFMP. KPIs of the WSFMP have been met.
Section 4.3	WSF-27	At each site, a real time water level logger (Odyssey water level logger) will be deployed to measure and record wetland water level at 1 hour intervals for a minimum period of 5 years. Following significant rainfall (3-4 weeks after an initial 150-200mm event), each control site will be assessed for the extent of surface water ponding and water pH and tannin levels. The information derived from monitoring control sites will help determine the success of the created compensatory habitat.	Compliant	At each site, a water level logger has been deployed to measure and record wetland water level at 1-hour intervals for a minimum period of 5 years. Following significant rainfall, each site was assessed for the extent of surface water ponding, water pH and tannin levels. Monitoring results are documented annually.
Section 4.3	WSF-28	Control sites will be visited at least three times per year, twice to download and service the hydro period loggers and once to assess Wallum Sedgefrog habitat and extent of inundation following rainfall. Should significant rainfall not occur in any one year, then the control sites will be visited prior to the end of April in order to assess Wallum Sedgefrog habitat in accordance with Wallum Sedge Frog habitat assessment during dry weather outlined in Box 1 of the WSFMP.	Compliant	Monitoring of water chemistry and hydroperiod at control sites was completed in January, March, November, and December 2021. Monitoring results are documented annually.
Section 5	WSF-29	Corrective actions (as outlined in Table 5.2) will be implemented to address risks to the successful establishment of Wallum Sedge Frog habitat ponds, preservation of the northern Wallum Sedge Frog	Compliant	Corrective actions have been identified as a result of monitoring completed and are documented in the annual

APPENDICES

		habitat corridor and the successful achievement of meeting all proposed success criteria.		monitoring report. Corrective actions are being progressively implemented.
Appendix B	WSF-30	Specific construction techniques and methods to be used within the Frog Zone and Buffer Zone will be reported within the Construction Environmental Management Plan (CEMP) for the release area and will also include a detailed Construction Technical Specification.	Compliant	Detailed Technical Specifications have been developed to guide construction of frog ponds in the Frog Zone and Frog Buffer. General measures to minimise impacts to Wallum Sedge Frog habitat are contained within the PCEMP.

Wallum Sedge Frog Offset and Contingency Strategy

The Wallum Sedge Frog Offset and Contingency Strategy outlines the approach to deliver compensatory habitat in the Environmental Protection Zone that can be used if patches of the 152 ha of created compensatory habitat in the Frog Zone and Frog Buffer do not meet the KPIs as defined in the WSFMP. The plan outlines the triggers for offset implementation and timing and the mechanism for delivery.

Table A 6: Compliance Assessment of the Wallum Sedge Frog Offset and Contingency Strategy (Revision 5, May 2016)

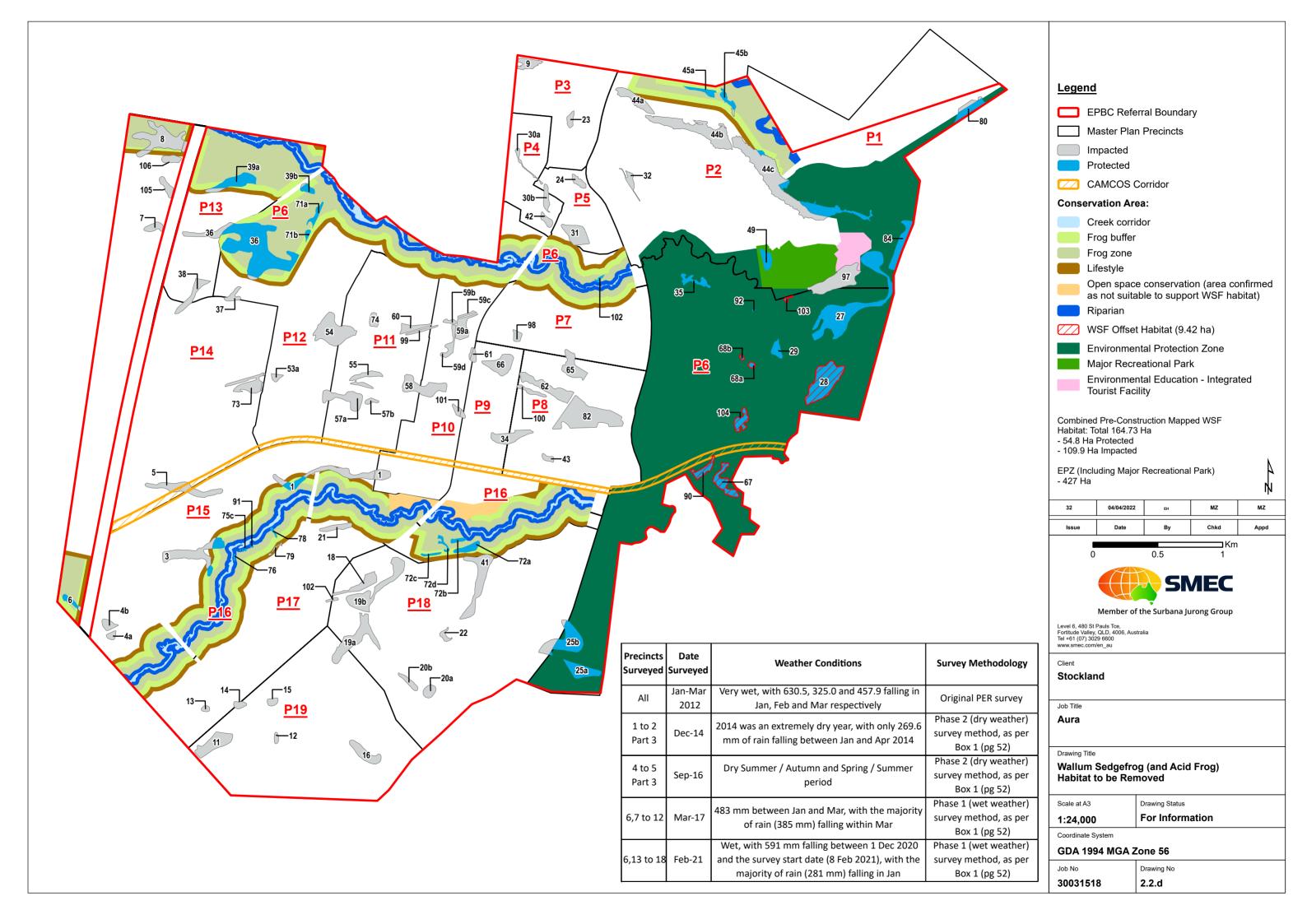
Section	ld.	Condition	Is the Project Compliant with this Condition	Evidence/Comments
3.1	WSF OCS-	Biannual monitoring of the key performance criteria in table 3 of the Wallum Sedge Frog Offset and Contingency Strategy (including success criteria in the WSFMP) for areas of created compensatory habitat within a development precinct for the 3 year 'on-maintenance period'.	Compliant	Created habitat is monitored bi-annually and assessed against the success criteria in the WSFMP. See Table A 5, Id. WSF-26 for monitoring results. Under the Conservation Infrastructure Agreement, the first two phases of Precinct 2 conservation lands achieved Practical Completion on 5 April 2018 and reached Off Maintenance on 19 May 2021. The remaining conservation lands under the Precinct 2 ERP achieved Practical Completion on 11 December 2020. No other habitat areas have reached On Maintenance. Bi-annual monitoring and annual reporting has been completed in accordance with Environmental Rehabilitation Plans and WSFMP.
3.1	WSF OCS- 2	Key performance criteria are met for an area of created compensatory habitat after the 3 year 'On Maintenance period', meaning the applicable area of created compensatory habitat can be handed over in accordance with the Conservation Infrastructure Agreement.	Compliant	Under the Conservation Infrastructure Agreement, the first two phases of Precinct 2 conservation lands achieved Practical Completion on 5 April 2018 and reached Off Maintenance on 19 May 2021. No other habitat areas have reached Off Maintenance.

3.1	WSF OCS-3	If the key performance criteria have not been met by the end of the 3 year 'On Maintenance period' a further nine years of continued monitoring and corrective actions can be undertaken.	Compliant	Under the Conservation Infrastructure Agreement, the first two phases of Precinct 2 conservation lands achieved Practical Completion on 5 April 2018 and reached Off Maintenance on 19 May 2021. The remaining conservation lands under the Precinct 2 ERP achieved Practical Completion on 11 December 2020, signifying commencement of the initial 3 year 'on maintenance period'. No other habitat areas have reached On Maintenance. Bi-annual monitoring and annual reporting has been completed in accordance with the Environmental Rehabilitation Plan and WSFMP.
	WSF OCS-	Bi-annual monitoring reports specify whether a particular parcel of compensatory habitat is successful and thus when a particular parcel of compensatory habitat can be taken 'off maintenance'.	Compliant	Bi-annual monitoring and annual reporting has been completed in accordance with the Environmental Rehabilitation Plans and WSFMP. Monitoring of compensatory habitat that is On Maintenance is continuing.
3.1	WSF OCS-	The preconstruction habitat survey area (including habitat quality rating) has been applied to determine area of failed created compensatory habitat to be offset, where the key performance criteria have not been met by the end of the 12 year 'On Maintenance period' (including the additional nine years monitoring and application of corrective actions).	Not applicable	No areas of created compensatory habitat have exceeded the 12 year On Maintenance period.
5.2 (and 3.3)	WSF OCS-	Reporting of the status of compensatory habitat creation and offset delivery including: Results of any pre-clearing Wallum Sedge Frog habitat surveys (including habitat score in accordance with table 5 of the WSF OCS) Results of any Wallum Sedge Frog habitat condition surveys in the Environmental Protection Zone	Compliant	Pre-clearing Wallum Sedge Frog Surveys As per Box 1 within the WSFMP, Phase 1 preconstruction survey was undertaken on 23-25 March and 3 April 2017 across Precincts 6-16+18. The following Phase 2 preconstruction surveys of Wallum Sedge Frog habitat have also been carried out, immediately prior to the removal of habitat:

		A quantification of Wallum Sedge Frog habitat protected and Wallum Sedge Frog habitat removed or destroyed to tally to the allowed maximum of 152 ha impacted Calculation of areas of created compensatory habitat and results of any maintenance monitoring Calculation of areas of Wallum Sedge Frog Habitat created in the EPZ as offsets and results of any maintenance monitoring Calculation of areas of created or restored Wallum Sedge Frog habitat that has met the key performance indicators in both the compensatory habitat and offset areas.		 Precinct 1, 2 and Part 3/4 was undertaken on 4 January, 6 February and 2 December 2014 Precinct 3 and Part 3/4 was undertaken on 23 September 2016 Precincts 7-12 was surveyed on 23 September 2017 Precincts 10-11 Part 7-9+11-12, 15 was surveyed on 20 March 2018 Bells Creek Alignment (stages 3 and 4) was surveyed on 16 December 2020. Existing habitat in the Environmental Protection Zone has been surveyed during pre-construction surveys of the adjacent Precinct area. Wallum Sedge Frog Habitat Condition Surveys Habitat quality scores have been calculated for all Wallum Sedge Frog breeding habitat impacted. The results are documented in the pre-construction survey reporting. Calculation of Wallum Sedge Frog Habitat Protected, Removed or Destroyed The ledger of areas of created compensatory habitat is provided in Appendix C and monitoring results are reported under the WSFMP in Table A 5. Wallum Sedge Frog habitat to be created in the EPZ as offsets will commence in accordance with the relevant Precinct Environmental Rehabilitation Plan, Environmental Protection Plan and Conservation Infrastructure Agreement.
3.3	WSF OCS-	The Wallum Sedge Frog Habitat map (Map 2.2d) is updated after each pre-construction survey to track	Compliant	The latest version of Map 2.2d (April 2022) is provided in Appendix B.

		the areas of Wallum Sedge Frog Habitat protected, created and removed.		
4.2	WSF OCS-8	Opportunities for improving existing Wallum Sedge Frog Habitat or creating new Wallum Sedge Frog Habitat are identified during the preparation of each Precinct's Environmental Rehabilitation Plan, including consideration of areas for delivery of offsets within the Environmental Protection Zone. The habitat quality of areas proposed as potential offsets (either enhancement of existing low-quality Wallum Sedge Frog Habitat or for newly created habitat) will be assessed in accordance with the habitat score approach in table 5 of the WSF OCS and the results of the EPBC Act Offset Assessment Guide calculator.	Compliant	Precinct Environmental Rehabilitation Plans include the following measures to improve existing or create new Wallum Sedge Frog habitat: Precinct 2 - 8.4 ha for habitat enhancement works and 0.3 ha of habitat reconstruction Precinct 3-5 - 8.3 ha for habitat enhancement works. Precinct 10-12 – 2.99 ha for habitat enhancement works. Habitat enhancement and re-construction works will be undertaken in accordance with the requirements of the relevant Precinct Environmental Rehabilitation Plan, Environmental Protection Plan and Conservation Infrastructure Agreement.
4.2	WSF OCS- 9	An area of created compensatory habitat that fails to meet the key performance indicators after the maximum total maintenance period of 12 years, is offset by the offset established in the Environmental Protection Zone. The actual area required to be covered by the offset contribution has been calculated based on the habitat quality scores and the results of the EPBC Act Offset Assessment Guide calculator.	Not applicable	No areas of created compensatory habitat have exceeded the 12 year On Maintenance period.

Appendix B Map 2.2D



Appendix C Ledger of Wallum Sedge Frog Habitat Created, Retained and Removed

	Existing WSF	Exis	ting Habitat Protected (h	a)	Created Compensatory	Created Compensatory
Master Plan Precinct	Habitat Impacted (ha)	Conservation Zones	EPZ (Precinct 6)	Sum	Habitat On- maintenance*	Habitat Off- maintenance*
Precinct 1 (Stage 1)	0.45	0.00	1.30	1.30	NA	NA
Precinct 2 (Stage 2)	16.47	1.51	4.27	5.78	0.00	22.03
Precinct 3, 4 and 5 (Stage3)	6.76	4.65	6.16	10.81	8.86	0.00
Precincts 7,8 and 9 (Stage 4)	15.71	0.00	1.01	1.01	16.40	0.00
Precincts 10,11 and 12 (Stage 5)	17.9	13.29	9.19	22.48	58.30	0.00
Precincts 13, 14 and 15 (Stage 6)	4.60	4.44	1.40	5.84	64.44	0.00
Precincts 17, 18 and 19 (Stage 7)	2.83	2.04	5.44	7.48	62.78	0.00
TOTAL	64.72	25.93	28.77	54.70	210.78	22.03

NA = Not Applicable - Compensatory habitat will not be created in the Precinct

^{*}The area of compensatory habitat that is 'On Maintenance' and 'Off Maintenance' has been determined as per the success criteria outlined in the Wallum Sedge Frog Management Plan. Note that the use of these terms are not related to the 'On Maintenance' and 'Off Maintenance' handover processes as outlined in the Environmental Protection Plan or the Caloundra South Infrastructure Agreement.

Redefining exceptional Through our specialist expertise, we're challenging boundaries to deliver advanced infrastructure solutions. www.smec.com